Cape Forchu

Yarmouth, Nova Scotia

Coordinates: N43°47.657 W066°09.288

Geocaching.com code: GC11K5K

Type of Cache: Earthcache*

This spot marks the most southwesterly point of Nova Scotia. Its harbour was once the jumping off place for ships heading to New England. Today, fishing fleets head out into the Gulf or across the end of Bay St. Mary to reach the Bay of Fundy. This site embodies cultural history and physical geography in its very accessible but stark setting at a tip of land, the most southwest point of Nova Scotia.

This shoreline is thought to have had its first European visitation by Leif Erickson in 1007. Samuel de Champlain landed here in May 1604 and provided the name, relating to its "fork" like surroundings. By the late 19th century, Yarmouth was the second largest port of sailing ship registry in Canada. The wealth of the town at that time is still evident in its residential historic district.



Geologically, you are looking at a massive volcanic formation. At this site, if you look carefully, you will be able to find pock marks where lava "bombs" fell back to the ground into still molten lava.

Cape Forchu has convenient parking, an interpretive centre, a small cafe, and a new coastal trail. The site is open year round but some services are seasonal. The athletic can climb on the rugged rocks. You will observe sea birds and maybe seals.

Learn more about this area:

www.capeforchulight.com

Thank you to: Treasurehumper (cache owner), Dan Earle (Gulf of Maine Institute)

Passport Question:

What is the name of the red boat on the "Lost to the Sea" interpretive panel?

*Please note: To log this Earthcache, please visit Geocaching.com for additional tasks or questions to be completed.

The Gulf of Maine Council on the Marine Environment's (GOMC) 2012-2017 Action Plan identifies goals for three broad issues that benefit significantly from regional collaboration:

- 1. Restore and conserve habitat
- 2. Environmental and human health
- 3. Sustainable communities

More information on the GOMC, its partners and its activities can be found at www.gulfofmaine.org

<u>Did You Know</u>: The Gulf of Maine Council has presented awards to many individuals who have supported the work of the Gulf of Maine Institute: Linda Kukis Scherf (2000) for her Gulf of Maine Institute Without Walls youth stewardship program; John Terry (2008) for his mapping programs and stewardship programs; and Roger Outhouse (2012) for the environmental work done by his Gulf of Maine Institute youth team



Annapolis Royal Marsh

Annapolis Royal, Nova Scotia

Coordinates: N44° 44.655 W065° 30.841

Geocaching.com code: GC11X03

Type of Cache: Earthcache*

The Annapolis Royal Marsh was developed through a partnership with Ducks Unlimited and the town of Annapolis Royal. This constructed freshwater wetland/marsh was completed in 2002 and is primarily used to treat the community's wastewater before it enters the Annapolis River. However, it also provides habitat for a wide variety of wetland species, such as frogs and muskrats, and serves as an important breeding ground for waterfowl. Great blue heron, sandpipers, black duck, blue and green-winged teal, grebes, sora rails, red-winged blackbirds, song sparrows and yellow warblers have been spotted in this marsh.

A recreational trail, French Basin Trail, surrounds the marsh. Interpretative panels are located at various spots along the trail during the summer season and enable visitors to explore the marsh and learn about the importance of wetland conservation. The constructed



wetland has become a major attraction in the community and has made nature very accessible to residents and visitors. The local schools are also starting to incorporate field trips to the wetland into their program of study.

Nearby, on the causeway over the Annapolis River, you can also find the **Annapolis Royal Power Generating Station** (N 44° 45.222 W 065° 30.687). Opened in 1984, the generating station was initially designed as a pilot project to determine the viability of larger tidal generation on the Bay of Fundy. This 20 MW tidal power station is currently the only modern tidal generating station in North America and it harnesses the tidal difference created by the large tidal range. While effectively generating enough 'clean' electricity to power over 4000 homes, increased river bank erosion has been experienced both upstream and downstream and there have been two notable cases of impacts on marine life.

Learn more about this area:

www.annapolisriver.ca/frenchbasintrail.php www.nspower.ca/en/home/about-us/how-we-make-electricity/renewable-electricity/annapolis-tidal-station.aspx

Thank you to: pharma-geologist (cache owner), Ashley Sprague (NS Dept. of Fisheries and Aquaculture)

Passport Question:

According to the panel "The French Basin Trail", what ship visited Port Royal in 1636?

*Please note: To log this Earthcache, please visit Geocaching.com for additional tasks or questions to be completed.

The Gulf of Maine Council on the Marine Environment's (GOMC) 2012-2017 Action Plan identifies goals for three broad issues that benefit significantly from regional collaboration:

- 1. Restore and conserve habitat
- 2. Environmental and human health
- 3. Sustainable communities

More information on the GOMC, its partners and its activities can be found at www.gulfofmaine.org

Gulf of Maine Council on the Marine Environment Certarating 25 years of action for a healthy any brannert

<u>Did You Know</u>: In 2002, the Gulf of Maine Council presented an award to **Ducks Unlimited Canada** for it efforts in impacting 17,686 hectares (43,701 acres) of wetland and associated upland habitats in Nova Scotia since the 1970's. Their work includes creating freshwater wetlands, conserving landscapes with wetland habitats, and working with landowners to restore riparian buffer zones, promote soil conservation, and on wastewater management projects. In 2007 and 2009, the Gulf of Maine Council's Habitat Restoration Program awarded grants to the **Clean Annapolis River Project** for restoration planning at the French Basin Salt Marsh and the assessment and removal of the Clementsport Dam.

Grand Pré

Grand Pré, Nova Scotia

Coordinates: N45° 06.205 W064° 18.656

Geocaching.com code: N/A

Type of Cache: Virtual



The Grand Pré area has a long and rich environmental and cultural history. In July 2012, UNESCO recognized the Landscape of Grand Pré as a World Heritage Site.

Grand Pré was an Acadian settlement from 1682 to 1755. Much of the low lying agricultural lands visible from the look-off owe their origins to the Acadian settlement. Originally salt marshes, the Acadians claimed these fertile agricultural lands from the Bay of Fundy and its highest tides in the world by a series of dykes and aboiteaus. These lands have essentially been continuously farmed and augmented by generations of New England, Loyalist, and Dutch farmers. Grand Pré National Historic Site of Canada, operated by Parks Canada, commemorates the historical settlement, the deportation of the Acadians between 1755 and 1762, and the role of this site as the heart of *Acadie*.

For the Mi'kmaw, who have hunted and fished in these areas for millennia, nearby Cape Blomidon, is where the legendary Kluscap (Glooscap) keeps a watchful eye over his people.

The Minas Basin, and its beaches, shorelines, tidal flats and offshore islands, also provide globally important staging and migration areas for waterfowl and shorebirds. **Evangeline Beach**, located across the dykeland (N 45°



o8.290' W o64° 19.143), is an ideal area to view these shorebirds including the Semipalmated Sandpiper (*Calidris pusilla*). At the peak migratory season, flocks of shorebirds, which can number into the thousands, may be seen running along the mud flats or flying in tight formation along the shore. Environment Canada's **Boot Island National Wildlife Area**, at the mouth of the Gaspereau River just to the southeast, also supports significant populations and breeding colonies of Herring Gull, Great Black-backed Gull, Great Blue Heron, and Double-crested Cormorant. Due to the significant shorebird concentrations, this area was declared a Wetland of International Importance for the protection of shorebirds under the UNESCO International Ramsar Convention, and was also declared a Hemispheric Shorebird Reserve as part of the Western Hemisphere Shorebird Reserve Network.

Learn more about this area:

www.landscapeofgrandpre.ca/ www.pc.gc.ca/eng/lhn-nhs/ns/grandpre/index.aspx www.ec.gc.ca/ap-pa/default.asp?lang=En&n=1AB8BA89-1

Thank you to: Geraldine Arsenault (Parks Canada), Colin MacKinnon (Environment Canada), Christophe Rivet (Environment Canada), Kathryn Parlee (Environment Canada) and Hillary Davis

Passport Question:

- What artist's painting depicts the collaborative building of dykes at Grand Pré during the Acadian Period? (Hint: read the interpretive panel)
- Bonus @ Evangeline Beach: What is the peak period of shorebird migration for this area? (Hint: read the interpretive panel)

The Gulf of Maine Council on the Marine Environment's (GOMC) 2012-2017 Action Plan identifies goals for three broad issues that benefit significantly from regional collaboration:

- 1. Restore and conserve habitat
- 2. Environmental and human health
- 3. Sustainable communities



Burntcoat Head

Burntcoat, Nova Scotia

Coordinates: N45° 18.679 W063° 48.344

Geocaching.com code: GC3GVXH

Type of Cache: Earthcache*





Please use caution and pay attention to the tides!

Predicted tide times and heights: http://www.waterlevels.gc.ca/eng/station?sid=270

Burntcoat Head, located within the Minas Basin of the Bay of Fundy, is officially recognized as having the highest tides in the world. Over 100 billion tonnes of water flow into the Bay of Fundy every 12 hours and 25 minutes (= one tide cycle). Between high tide and low tide, there can be as much as 16 metres (52 feet) difference in water level at this site.

During low tide, you can walk along the beach and on the ocean floor to explore tide pools or hunt for fossils, rocks and shells. During high tide, the creek and nearby marshlands are covered by water giving the appearance of a lake.

Burntcoat Head is also one of only five locations in Canada where the threatened Atlantic Mud-piddock, a clam-like mollusc, is found.



A lighthouse was first built at Burntcoat Head in 1858 to support the booming maritime trade and wooden ship building industries. With the end of that era, a lighthouse was no longer needed for navigational purposes and was eventually replaced with a skeleton mast. In the 1990s, to commemorate the area's history and its recognition as the site with the world's highest tides, the Burntcoat Head Park Lighthouse and Interpretive Centre was opened. The Park, opened during the summer season, contains a replica lighthouse, walking trails and interpretive displays about the natural and human history of the area.

Learn more about this area:

www.burncoathead.com/index.htm www.tides.gc.ca/eng

Thank you to: Team Fährtensucher (cache owner), Burntcoat Head Park Lighthouse and Interpretive Centre, Bill Whitman (NS Dept of Fisheries & Aquaculture)

Passport Question:

- What is the date on the concrete block near the lighthouse entrance?
- Bonus: What is written on the brass plaque on the granite monument next to the lighthouse?

*Please note: To log this Earthcache, please visit Geocaching.com for additional tasks or questions to be completed.

The Gulf of Maine Council on the Marine Environment's (GOMC) 2012-2017 Action Plan identifies goals for three broad issues that benefit significantly from regional collaboration:

- 1. Restore and conserve habitat
- 2. Environmental and human health
- 3. Sustainable communities



Joggins Fossil Cliffs

UNESCO World Heritage Site

Joggins, Nova Scotia

Coordinates: N45° 41.756 W064° 27.029

Geocaching.com code: GCN186 Type of Cache: Earthcache*





Please use caution and pay attention to the tides!

Predicted tide times and heights: http://www.waterlevels.gc.ca/eng/station?sid=215

The Joggins Fossil Cliffs are a world-class palaeontological site stretching approximately 15 kilometres (10 miles) along the shoreline of the Bay of Fundy near the town of Joggins. The cliffs reveal the most comprehensive sampling, or fossil record, of terrestrial life from the Carboniferous Period, some 300 million years ago. The constant erosion from the Bay of Fundy's tides continually exposes new fossils making the cliffs one of the easiest places in the world to find fossils. To

date, nearly 200 different species of plants, amphibians and reptiles have been identified from the fossils found here.

The area also has a long history of coal mining, with coal seams exploited as early as 1686 by local Acadian settlers. Coal mining played an important role in the history of the region until the 1950s when the mines were eventually closed.

Due to the global significance of this site, the cliffs were designated a Special Place under the Province of Nova Scotia's Special Places Protection Act in 1989. In 2008, the cliffs were also officially inscribed as a UNESCO World Heritage Site. To protect the site for scientific research, take only pictures and leave only footprints. In Nova Scotia, the law only lets you collect fossils if you have a *Heritage Research Permit* from the provincial government.

The Joggins Fossil Centre (open April through October) was built on a brownfield site reclaimed from the mining industry. The building itself was designed to mimic the

formations of the cliffs, and the shape of the building is reminiscent of the old Joggins No. 7 mine that once stood at the site. To respect the natural value of the area, and to minimize the building's footprint, the Centre incorporates many sustainable and green building features including: a wind turbine generator; a solar hot water heating system; passive solar heat and light collection; a green roof; and washroom fixtures that reduce water consumption. The cliffs are accessible to the public and guided tours of the site are provided by staff from the Centre.



jogginsfossilcliffs.net/ whc.unesco.org/en/list/1285/

Thank you to: Maritime Geocaching Association (cache owner), The Joggins Fossil Institute

Passport Question:

- Abraham Gesner (in 1836) said that "something" turned to stone.....what was that?
- Bonus: In the "evolutionary maze" in the play space at the Joggins Fossil Centre we learn about causes of extinction. How does the maze communicate the extinction of Saber-tooth tigers?

*Please note: To log this Earthcache, please visit Geocaching.com for additional tasks or questions to be completed.

The Gulf of Maine Council on the Marine Environment's (GOMC) 2012-2017 Action Plan identifies goals for three broad issues that benefit significantly from regional collaboration:

- 1. Restore and conserve habitat
- 2. Environmental and human health
- 3. Sustainable communities



Sackville Waterfowl Park

Sackville, New Brunswick

Coordinates: N45° 54.120 W064° 22.000

Geocaching.com code: GC11F7C Type of Cache: Earthcache*



The Town of Sackville partnered with Environment Canada's Canadian Wildlife Service and Ducks Unlimited to establish the Sackville Waterfowl Park in 1988. Located in the heart of town, this 22 hectare (54 acres) wetland complex borders the Tantramar marshes and includes 4 km (2.5 miles) of trails and boardwalks where visitors can enjoy marshes, meadows, woodlands and ponds. The park is home to over 160 species of birds and almost 200 varieties of wild plants.

Historically, the park was part of an expansive salt marsh that was flooded daily by the Bay of Fundy tides. In the 1700s, Acadian settlers began draining the marshes and built an extensive dyke

system to gain access to the nutrient-rich soil for farming. Several farms still exist on the Tantramar marshes today.

The Sackville Waterfowl Park is a past winner of Environment Canada's



National Award for Environmental Achievement.

sackville.com/visit/attractions/waterfowl
www.ducks.ca/your-province/new-brunswick/wetlands-area/sackville/





Thank you to: paulandstacey (cache owner), Ashley Sprague (NS Dept of Fisheries & Aquaculture)

Passport Question:

- What is the structure located at these coordinates?
- Bonus: Who is the structure named after? (Hint: read the commemorative panel)

*Please note: To log this Earthcache, please visit Geocaching.com for additional tasks or questions to be completed.

The Gulf of Maine Council on the Marine Environment's (GOMC) 2012-2017 Action Plan identifies goals for three broad issues that benefit significantly from regional collaboration:

- 1. Restore and conserve habitat
- 2. Environmental and human health
- 3. Sustainable communities

More information on the GOMC, its partners and its activities can be found at www.gulfofmaine.org

<u>Did You Know</u>: In 2010, the Gulf of Maine Council presented **Chris Porter** with an award for his work forming the Tantramar Wetlands Centre, a community-based centre for wetlands education.



Mary's Point - Shepody National Wildlife Area

Harvey, New Brunswick

Coordinates: N45° 43.384 W064° 40.29

Geocaching.com code: N/A

Type of Cache: Virtual





Visitors must respect the "Do Not Cross onto the Beach" signs. These signs are typically up for 4-6 weeks during the sandpiper migration to protect critical shorebird roosting areas from disturbance.

Mary's Point is a 1200 hectare (2965 acre) wetland located just outside the community of Harvey. It is located within the **Shepody Bay National Wildlife Area**, which is administered by Environment Canada's Canadian Wildlife Service.

Each summer, for 4-6 weeks beginning in mid-July, the extensive mudflats of this area, and of the upper Bay of Fundy, provide an important stopover and refueling site for over 2 million migratory shorebirds. Semipalmated Sandpiper (*Calidris pusilla*) are the most commonly observed shorebird in this area and represent approximately 70% of the species' world population. The area is the only stop that these birds make on a 4,000 km (2,500 mi) journey from their summer breeding grounds in the Arctic to their overwintering home along the northern coast of South America.

In the early 1970s, naturalist Mary Majka and David Christie, along with biologists from the Canadian Wildlife Service began conducting the first shorebird surveys at Mary's Point. Their dedicated research confirmed the importance of Mary's Point as a shorebird migratory stopover area. In 1987, the area was officially named as Canada's first Western Hemispheric Shorebird Reserve and is now listed as a UNESCO Ramsar Wetland of International Importance.

The Mary's Point Interpretive Centre, located at this site and open Monday to Friday throughout July and August, offers a range of exhibits, interpretive panels and educational materials for visitors to learn more about the history and value of this site. The Canadian Wildlife Service maintains a trail to access the shorebird viewing area (please follow regulatory signs and remain on the trail to minimize disturbance to wildlife).

Learn more about this area:

www.naturenb.ca/mpbirds/ www.ec.gc.ca/ap-pa/default.asp?lang=En&n=263DB5D8-1

Thank you to: Edith McCormack, Colin MacKinnon (Environment Canada), Ashley Sprague (NS Dept. of Fisheries & Aquaculture)

Vishalla Singh, CWS

Passport Question:

• On the "Grindstone Conservation Easement" interpretation panel, what are two birds species represented by photos?

The Gulf of Maine Council on the Marine Environment's (GOMC) 2012-2017 Action Plan identifies goals for three broad issues that benefit significantly from regional collaboration:

- 1. Restore and conserve habitat
- 2. Environmental and human health
- 3. Sustainable communities

More information on the GOMC, its partners and its activities can be found at www.gulfofmaine.org

Gulf of Maine Council on the Marine Environment Celebrating 25 years of action for a healthy environment

<u>Did You Know:</u> In 1992, the Gulf of Maine Council presented an award **to Peter Pearce**, a marine wildlife conservation, naturalist and educator with Environment Canada's Canadian Wildlife Service. In 1997, the Council presented an award to **Peter Hicklin**, for two decades of outstanding work with Environment Canada's Canadian Wildlife Service on shorebirds and the ecology of the Upper Bay of Fundy. In 1996, **Mary Majka** received an award in recognition of her valuable contribution to shorebird research, the designation of Mary's Point and for her efforts to fundraise for the Mary's Point Interpretive Centre.

Fundy National Park

Alma, New Brunswick

Coordinates: N45° 35.973 W064° 56.883

Geocaching.com code: GC54J4Z

Type of Cache: Traditional*



Fundy National Park covers an area of approximately 207 km² (80 sq mi). Its landscape represents the Maritime Acadian Highlands. The Park includes the rugged coastline of the Bay of Fundy which is home to the highest tides in the world, as well as forests of the Caledonia Highlands which is part of the Appalachian Mountain range.

Fundy National Park falls within traditional Mi'gmag territory called Sikniktewag ("drainage area"). The Mi'gmag, Wolastoqiyik (Maliseet) and Passamaquoddy Aboriginal peoples have a long history with the area and consider it part of their traditional territory. In the 1800, the forests became attractive to a growing lumber industry. Logging and shipbuilding were closely intertwined throughout the 1800's, and several small communities developed in the area with saw mills, shipbuilding and fishing activities. By the mid-1920s, much of the thriving lumber and shipbuilding activities had declined and people had left the area in search of opportunities elsewhere.

In 1948, the area was chosen as New Brunswick's first national park. Fundy is one of Canada's few national parks to offer both a backcountry wilderness experience and an extensive development of recreational activities. The Park includes 3 large campgrounds, a salt-water heated swimming pool, a natural playground, over 120 km (75 miles) of hiking trails, as well as a motel and chalets provider and a nine-hole golf course. Within the Park, there are also a number of on-going research and environmental management activities including ecological monitoring, habitat restoration and species at risk recovery actions.

Fundy National Park also serves as the core area for the Fundy Biosphere Reserve. In September 2007, UNESCO

designated the Upper Bay of Fundy in New Brunswick as a Biosphere Reserve because of its unique geological formations, terrestrial and marine ecosystems, and cultural heritage. The Biosphere Reserve includes an area of over 430,000 hectares (1,000,000 acres) extending from the Tantramar Marsh near Sackville to St. Martins and inland to Moncton. Fundy National Park was also recently designated as a Dark Sky Preserve by the Royal Astronomical Society of Canada (RASC), which means that the Fundy National Park is one of Canada's best places to explore the night sky.



Learn more about this area:

www.pc.gc.ca/eng/pn-np/nb/fundy/visit.aspx fundy-biosphere.ca/en/ www.rasc.ca/dark-sky-site-designations

Thank you to: Cache Up NB (cache owner), Matt Klem (Cache Up NB), Nadine Gauvin (Parks Canada), Livia Goodbrand (Parks Canada)

Passport Question:

Who lived in the house near this site and what were they the first of?

*Please note: This geocache is part of the Cache Up NB/ Fundy National Park Geocaching Program and the Fundy National Park Passport 2014. For more information on this Passport visit: http://www.cacheupnb.com/fundy-park/

The Gulf of Maine Council on the Marine Environment's (GOMC) 2012-2017 Action Plan identifies goals for three broad issues that benefit significantly from regional collaboration:

- 1. Restore and conserve habitat
- 2. Environmental and human health
- 3. Sustainable communities



Musquash Estuary

Musquash, New Brunswick

Coordinates: N45°09.210 W066°13.745

Geocaching.com code: GC5789N

Type of Cache: Traditional



More than 85% of the original salt marshes in the Bay of Fundy have been altered or destroyed by humans over the past 300 years. The Musquash Estuary, located about 20 kilometres (12 miles) southwest of Saint John, is one of only a few remaining in the region that has not been significantly impacted by human development. It is the largest undeveloped, natural estuary in the Bay of Fundy. This productive estuary and saltmarsh is home to many birds, mammals, fish, invertebrates, and marine plants. Over 290 species of birds have been spotted in the Estuary, including abundant waterfowl and shorebirds. Beaver, fox, deer, moose, muskrat, harbour seal and even the occasional porpoise can also be found in the area.

The Musquash Estuary plays an important role in the region's heritage. Aboriginal groups are thought to have established seasonal camps along its shores. French settlers and, later, United Empire Loyalists have also been associated with early settlements in the area.

In 1998 the Conservation Council of New Brunswick (CCNB), with support from the Fundy North Fishermen's Association and the local community, proposed the Musquash Estuary and surrounding intertidal area as a candidate Marine Protected Area (MPA) under the Oceans Act. In December 2006 the Musquash Estuary, including the waters, marshes, and



intertidal zone, received formal designation as a protected area. The Musquash MPA and administered intertidal area are managed by Fisheries and Oceans Canada in collaboration with an advisory committee composed of representatives from government, non-government organizations, First Nations, industry, and local community groups. In recognition of the importance of the area, complimentary conservation efforts by the Nature Conservancy of Canada, Ducks Unlimited, and the Province of New Brunswick have led to the protection of the majority of the lands surrounding the Estuary, as well as the watershed that feeds the Estuary.

This geocache was created by the CCNB specifically for this GeoTour. A detailed description on how to find the site is available on geocaching.com.

Learn more about this area:

 $\underline{www.dfo-mpo.gc.ca/oceans/marineareas-zonesmarines/mpa-zpm/atlantic-atlantique/musquash-eng.htm}\\ \underline{www.conservationcouncil.ca/our-programs/fundy-baykeeper/musquash-marine-protected-area/}$

Thank you to: Matt Abbott (Conservation Council of New Brunswick), Tanya Koropatnick (Fisheries & Oceans Canada)

Passport Question:

• What colour string is securing the cache in place?

The Gulf of Maine Council on the Marine Environment's (GOMC) 2012-2017 Action Plan identifies goals for three broad issues that benefit significantly from regional collaboration:

- 1. Restore and conserve habitat
- 2. Environmental and human health
- 3. Sustainable communities

More information on the GOMC, its partners and its activities can be found at www.gulfofmaine.org

Gulf of Maine Council on the Marine Environment celevating 25 years of action for a healthy anytomount

<u>Did You Know</u>: In 2004 and 2006, the Gulf of Maine Council's Habitat Restoration Program awarded grants to **Ducks Unlimited**Canada for restoration, research and monitoring within the Musquash Marsh. In 2007, the Gulf of Maine Council presented an award to the **Friends of the Musquash** for facilitating the creation of a Marine Protected Area in the Musquash Estuary, which was declared the first Marine Protected Area in New Brunswick and the Bay of Fundy.

St. George Gorge

St. George, New Brunswick

Coordinates: N45° 07.669 W066° 49.548

Geocaching.com code: GC3JPHC

Type of Cache: Traditional

The Magaguadavic River runs through the town of St. George and dramatically falls 21 metres (69 feet) into the gorge.

This picturesque site has a significant and varied industrial history and many of the original buildings are still operating. Since 1784, hydro power generated from the gorge has powered industries such as shipbuilding, lumbering, saw and pulp mills, and an electrical power plant. The first dam, constructed in the 1860s, was originally used for lumbering purposes


and was later modified for use in the granite and pulp and paper industries. Since 2004, the dam has been used as an electrical power generating plant.

Shortly after the dam was built, the salmon ladder was installed to benefit stocks of wild salmon that migrate up the Magaguadavic River to spawn. The ladder has assisted a serious conservation effort to protect and enhance the wild salmon populations.

This site is also home to the 'Old Pine Tree' which overlooks the gorge and is thought to be one of the oldest living trees in the province.



www.town.stgeorge.nb.ca/gorge.htm www.historicplaces.ca/en/rep-reg/placelieu.aspx?id=6732



Thank you to: forestfauna (cache owner), Mark McGarrigle, Jason Naug (Fisheries & Oceans Canada)

Passport Question:

• What Color is the railing going down to the river?

The Gulf of Maine Council on the Marine Environment's (GOMC) 2012-2017 Action Plan identifies goals for three broad issues that benefit significantly from regional collaboration:

- 1. Restore and conserve habitat
- 2. Environmental and human health
- 3. Sustainable communities



Cobscook Bay State Park

Dennysville, Maine

Coordinates: N44° 50.580 W067° 09.534

Geocaching.com code: GC4B1WW

Type of Cache: Traditional*



This 888 acre (360 hectare) park, founded in 1965, is situated on part of the Moosehorn National Wildlife refuge and overlooks Cobscook Bay. Cobscook, the Maliseet-Passamaquoddy tribal word for "boiling tides", describes this setting where the tidal range averages 24 feet (7 metres).



Nutrient-rich salt water flowing in from the Gulf of Maine stimulates plankton growth, which in turn feeds a vast array of invertebrates (such as shellfish and marine worms). Eagles, ospreys, seals, otters and even the occasional bear enjoy the Bay's abundant fish, including smelt, alewives, shad, sea-run brook trout, striped bass and the Atlantic salmon.

Attracted by Cobscook Bay's sheltered coves, mudflats, and eelgrass beds, thousands of shorebirds stop over each fall to rest and forage as they migrate south from northern breeding grounds. The Bay's inner coves support a quarter of Maine's wintering black ducks and the state's highest concentration of bald eagles. A free birding list for the Cobscook Bay region is available at the Park entrance.

The park's geology is shaped by three primary forces: Cobscook Bay's powerful tides; the underlying bedrock

(a volcanic tuff-breccia that dates back to the Silurian Age roughly 420 million years ago); and the glacial action from the Wisconsinan ice sheet (approximately 12,000-18,000 years ago)- which deposited mud and an assortment of rock, sand, silt and clay known as glacial till. Where the bedrock is exposed, grooves left by the ice sheet (known as glacial striations) are visible on rock surfaces. For more information on this geologic legacy visit the park's Ice Age Trail. (*Excerpts largely taken from Cobscook Bay State Park on Maine.gov*)

Learn more about this area:

www.maine.gov/cobscookbay www.fws.gov/northeast/moosehorn/

Thank you to: Maine State Parks (cache owner), Gary Best (Maine State Parks)

Passport Question:

• The Bay is home to a variety of wildlife and bird watchers can expect to see many birds in the area. According to the educational card and fun facts hidden in the geocache, how many bird species can be counted in this area?

*Please note: This geocache is part of the Maine State Parks GeoTour. Why not take part! For more information on this GeoTour visit: www.maine.gov/dacf/parks/discover history explore nature/activities/geocaching.shtm

The Gulf of Maine Council on the Marine Environment's (GOMC) 2012-2017 Action Plan identifies goals for three broad issues that benefit significantly from regional collaboration:

- 1. Restore and conserve habitat
- 2. Environmental and human health
- 3. Sustainable communities



Colonial Pemaquid State Historic Site

Bristol, Maine

Coordinates: N43° 52.717 W069° 31.311 Geocaching.com code: GC4B1YH

Type of Cache: Traditional*



Colonial Pemaguid State Historic Sites displays one of northern New England's earliest communities. Visitors can use a telescopes onsite to observe the area and imagine what it was like in the 17th century, guarding the waters to the Pemaguid River and beyond.

The Fort House was built in the last guarter of the 18th Century by Alexander Nickels Jr., the son of Fort Frederick's last commander. Today the first floor of this building is open to the public. Inside you will find the period room or parlor which is decorated similar to how it may have been in the early 1800's, a library, exhibit room and archaeological laboratory. The Fort House was renovated through the efforts of the Friends of Colonial Pemaguid.



Near Colonial Pemaguid is the Salt Pond Preserve which honors environmental pioneer

Rachel Carson. She is credited with initiating the environmental movement. In an earlier work, The Edge of the Sea, Ms. Carson details her tide pool research on the shore of Muscongus Bay, near the southeastern tip of Pemaquid Point. This spot was designated as the Rachel Carson Salt Pond Preserve by The Nature Conservancy in 1966. The Wells Reserve and nearby Rachel Carson National Wildlife Refuge is another site to visit in this passport. (Excerpts largely taken from Colonial Pemaguid State Historic Site on Maine.gov)

Learn more about this area:

www.maine.gov/colonialpemaguid

Thank you to: Maine State Parks (cache owner), Gary Best (Maine State Parks)

Passport Question:

What is the name of the ship referred to in the education sheet hidden in the Maine State GeoTour cache?

*Please note: This geocache is part of the Maine State Parks GeoTour. Why not take part! For more information on this GeoTour visit: www.maine.gov/dacf/parks/discover history explore nature/activities/geocaching.shtm

The Gulf of Maine Council on the Marine Environment's (GOMC) 2012-2017 Action

- 1. Restore and conserve habitat
- 2. Environmental and human health
- 3. Sustainable communities

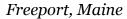
More information on the GOMC, its partners and its activities can be found at www.gulfofmaine.org

Plan identifies goals for three broad issues that benefit significantly from regional collaboration:



Did You Know: In 2004 and 2006, the Town of Bristol and the Pemaquid Watershed Association received grants from the Gulf of Maine Council's Habitat Restoration Program for marsh culvert replacement and salt marsh monitoring respectively.

Wolfe's Neck Woods State Park



Coordinates: N43° 49.246 W070° 04.905

Geocaching.com code: GC4B1Y0

Type of Cache: Traditional*



Wolfe's Neck Woods State Park is approx. 4.5 mi (7.2 km) from U.S. Route 1 and Freeport's bustling shopping district. The park bears its name from Henry and Rachel Wolfe, who were the first Europeans to permanently settle here in 1733. Most of the peninsula was cleared for farms, but over time this part returned to forest. In 1969, more than 200 acres (81 hectares) was given to the State by Mr. and Mrs. Lawrence M.C. Smith of Freeport.

The Park contains varied ecosystems, including white pine and hemlock forests, a salt marsh estuary, and the rocky shorelines on Casco Bays and the Harraseeket River. The Park's signature residents are the ospreys who nest on nearby Googins Island. These birds summer on the island and make their annual trek to South America each fall. The Park's Casco Bay Trail includes a number of interpretative panels that enable visitors to learn about the importance of the area.

Nearby, you can visit **Wolfe's Neck Farm**, a non-profit oceanfront farm on the shores of Casco Bay. The 626 acres (253 hectares), which include organic demonstration gardens, barnyard animals and nature trails, are open daily. The farm's educational programs include a summer day camp, school field trips and Teen Ag Program - teaching sustainable farming methods while growing produce for food pantries. The farm also hosts a series of annual events including farm-to-table dinners, barn dances, farm festivals and pumpkin hayrides.



Learn more about this area:

www.maine.gov/wolfesneckwoods

Thank you to: Maine State Parks (cache owner), Gary Best (Maine State Parks), Christine Tilburg (EcoSystem Indicator Partnership), and the Tilburg Family

Passport Question:

• In May, what might you see happening with the ospreys? (Hint: read the interpretive panel located approx. 10-12 feet from the geocache along the trail to the look-out point)



This site is part of the Gulf of Maine Council's **EcoSystem Indicator Partnership's (ESIP)** ICUC project. It is a citizen science project to document, through photographs, the status and changes in the environment at select sites over time. To submit a photo to the ICUC project, please put your camera directly above the osprey picture on the left of the sign. Direct your camera so that the "keep off" sign on the adjacent island is in the middle of your frame. To confirm photo orientation, see the photo above. Submit your photo (with the date and time it was taken) to: ESIPmail@gulfofmaine.org

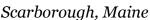
*Please note: This geocache is part of the Maine State Parks GeoTour. Why not take part! For more information on this GeoTour visit: www.maine.gov/dacf/parks/discover history explore nature/activities/geocaching.shtml

The Gulf of Maine Council on the Marine Environment's (GOMC) 2012-2017 Action Plan identifies goals for three broad issues that benefit significantly from regional collaboration:

- 1. Restore and conserve habitat
- 2. Environmental and human health
- 3. Sustainable communities



Scarborough Marsh



Coordinates: N43° 33.942 W070° 22.475

Geocaching.com code: Gc3TVV6

Type of Cache: Earthcache*





Be aware that this site is located by a busy road.

Scarborough Marsh is 3,100 acres (1,254 ha) and is the largest salt marsh in Maine. It was also one of Maine's first BirdLife International Important Bird Areas, part of a global effort to identify areas that are critical for bird conservation.

Scarborough Marsh formed over a long period of time. This low-lying area is relatively sheltered and less exposed to the waves and tides that erode the coast so sediment is deposited. Over time, sediment built up and marsh plants established. The plants trapped more sediment and gradually increased the height of the marsh and allowed it to expand. The marsh provides critical resting, breeding and feeding habitat for waterfowl, egrets, herons, glossy ibis and other shorebird species, and supports aquatic species.

The marsh has a long history of human use. Sokokis Indians hunted, trapped, clammed and fished here. In the 1600s, European settlers harvested salt hay for their livestock and used the area for pasture land. In the 1900s, the marsh became viewed as a cheap space to fill and develop - it was even proposed as a site for the town dump at one point. Recognizing the value and significant habitat the marsh provided, in 1957 the Maine Dept. of Inland Fisheries & Wildlife began a process to acquire it.

In 1972, Maine Audubon formed a partnership with the state and opened the Scarborough Marsh Audubon Center. Opened between June and September, it serves as a nature center for the marsh and provides exhibits and walks where a visitor can learn about the natural environment and value of the marsh.



Learn more about this area:

<u>maineaudubon.org/find-us/scarborough-marsh/</u> www.maine.gov/dacf/mnap/focusarea/scarborough marsh focus area.pdf#sthash.TepXoBFs.dpuf

Thank you to: eebee (cache owner), Christine Tilburg (EcoSystem Indicator Partnership), and the Tilburg Family

Passport Question:

• What two mammals are at the top of the "life in a Maine salt marsh" sign?



This site is part of the Gulf of Maine Council's **EcoSystem Indicator Partnership's (ESIP) ICUC project**. It is a citizen science project to document, through photographs, the status and changes in the environment at select sites over time. To submit a photo to the ICUC project, walk through the interpretive center to the back deck. Place your camera on the top horizontal edge of the "Scarborough Marsh" sign above the "S". To confirm photo orientation, see the photo above. Submit your photo (with the date and time it was taken) to: ESIPmail@gulfofmaine.org

*Please note: To log this Earthcache, please visit Geocaching.com for additional tasks or questions to be completed.

The Gulf of Maine Council on the Marine Environment's (GOMC) 2012-2017 Action Plan identifies goals for three broad issues that benefit significantly from regional collaboration:

- 1. Restore and conserve habitat
- 2. Environmental and human health
- 3. Sustainable communities



Wells National Estuarine Research Reserve

Wells, Maine

Coordinates: N43° 19.926 W070° 33.313

Geocaching.com code: GC2V8TA

Type of Cache: Traditional



Estuaries are the transition between the land and the sea. These coastal ecosystems are where fresh water from rivers and salt water from the sea mix, and they are some of the most productive ecosystems on Earth. Estuaries provide important habitat for many plants and animals, they provide natural flood protection for our coastal communities, and also help to protect coastal water quality by filtering land-based pollutants from water as it passes through the estuary. However, estuaries are vulnerable to pollution, sedimentation, climate change, invasive species and other threats which can affect their health and long-term survival.

In 1984, the estuary was designated a National Estuarine Research Reserve by the National Oceanic and Atmospheric Administration (NOAA). The Wells National Estuarine Research Reserve is part of a system of 28 Reserves around the country. The Wells Reserve protects 2,250 acres (910 ha) of dunes, beaches, salt marshes, freshwater wetlands, forest and fields within the watersheds of the Little River, Webhannet River, and Ogunquit River. It is a regional center for education, training and outreach, and also conducts and supports research, studies and monitoring. The Wells Reserve is open every day and offers public access to its grounds. The historic buildings of Laudholm Farm, also on the National Register of Historic Places, serve as an educational and research center for visitors and scientists.

Nearby you will also find the **Rachel Carson**National Wildlife Refuge. The Refuge was established in 1966 by the US Fish and Wild Service in cooperation with the State of Maine to protect valuable salt marshes and estuaries for migratory birds. It was named after Rachel Carson, a world-renowned marine biologist, author and environmentalist. In 1962, she published the book Silent Spring, which linked the use of post-World War II chemical pesticides and impacts to the environment and wildlife. She has been credited with launching the contemporary environmental movement and awakening the concern of Americans for the environment



Learn more about this area:

www.wellsreserve.org/ www.fws.gov/refuge/rachel_carson/

Thank you to: geosula (cache owner), Wells National Estuarine Research Reserve

Passport Question:

• The sign on the railing at this site refers to which exotic plant that can invade a marsh when tidal flow is blocked?

The Gulf of Maine Council on the Marine Environment's (GOMC) 2012-2017 Action Plan identifies goals for three broad issues that benefit significantly from regional collaboration:

- 1. Restore and conserve habitat
- 2. Environmental and human health
- 3. Sustainable communities

More information on the GOMC, its partners and its activities can be found at www.gulfofmaine.org

Gulf of Maine Council on the Marine Environment Celebrating 25 years of action for a healthy environment

<u>Did You Know</u>: In 2003 and 2006, the **Wells National Estuarine Research Reserve** received grants from the Gulf of Maine Council's Habitat Restoration Program for oyster habitat establishment and for salt marsh monitoring and management at Drakes Island. The **Wells National Estuarine Research Reserve** also received an award from the Council for its excellence in science, communication, partnerships, education, and stewardship of the Gulf of Maine coastal ecosystems in 2009.

Bunker Creek

Durham, New Hampshire

Coordinates: N43° 08.279 W070° 53.250

Geocaching.com code: GC16W54

Type of Cache: Traditional*



Bunker Creek has three major wildlife habitat attractions. The shoreline along Bunker Creek is prime waterfowl nesting habitat. The large white pine trees along the creek are potential eagle perch sites. The upland is maintained as shrub

habitat, being rotationally mowed to sustain this habitat type, important to so many wildlife species.

The Great Bay began to shape 15,000 years ago, when the last glacier retreated, leaving behind a flooded valley that became Great Bay. This remarkable estuary, with fresh water from seven rivers and numerous creeks, creates a watershed that drains one-quarter of New Hampshire (930 square miles / 2400 square kilometres), before it meets up with tidal waters and empties into the Gulf of Maine. These lands are home to many species of wildlife, making Great Bay one of the most productive estuaries along the East Coast.

The Bunker Creek trail, located on this property, begins behind the barn and will lead you to the Bunker family graveyard. (Text above taken with permission from The Great Bay National Estuarine Research Reserve geocache passport).



Learn more about this area:

www.greatbay.org/

To view how the seasons affect the creek over the year visit Blake Gumprecht photo stream: www.flickr.com/photos/gumprecht/sets/72157623166537668/page3/. His photos are also for sale.

Thank you to: horseshoe crab (cache owner), Great Bay Discovery Center

Passport Question:

• When did Valentine Bunker die? (Hint: Make your way to the Graveyard, behind the barn to the right)

*Please note: This site is also part of the Great Bay Geocache Passport. Download your copy here: http://greatbay.org/documents/greatbaypassport.pdf Also make sure to punch your Great Bay Geocache Passport with the special hole punch found in the cache.

The Gulf of Maine Council on the Marine Environment's (GOMC) 2012-2017 Action Plan identifies goals for three broad issues that benefit significantly from regional collaboration:

- 1. Restore and conserve habitat
- 2. Environmental and human health
- 3. Sustainable communities

More information on the GOMC, its partners and its activities can be found at www.gulfofmaine.org

<u>Did You Know</u>: The University of New Hampshire(UNH) is located in the town of Durham (near Bunker creek). The **UNH Marine Docents** won an award from the Gulf of Maine Council in 2000, for 20 years of increasing public awareness of the marine environment through their volunteer efforts as trained community outreach volunteers.



North Mill Pond

Portsmouth, New Hamsphire

Coordinates: N43° 04.291 W070° 46.343

Geocaching.com code: GC34HAH

Type of Cache: Traditional



North Mill Pond is a shallow urban, tidal pond that receives freshwater mainly from Hodgson Brook and regular tidal flow from the Piscatagua River. The land surrounding the North Mill Pond is among the most significantly impacted in the Portsmouth region, as it was one of the first areas to experience development. Due to hard work by many volunteers and organisations, by the early 1980s the North Mill Pond was slowly becoming a functioning tidal marsh again. There were sightings of horseshoe crabs, egrets, gulls, night herons, and numerous small birds, especially on the mud flats at low tide. A local resident group, the Advocates for the North Mill Pond (ANMP) formed to protect and restore North Mill Pond.

ANMP recognized that in order to improve the condition of the Pond, they also needed to focus restoration efforts on Hodgson Brook. With



support from the New Hampshire Department of Environmental Services and the City, the Hodgson Brook Restoration Project was launched in 2004. Many Portsmouth area businesses and community members have contributed to The Hodgson Brook Restoration Project by providing office space, donations that have funded projects and volunteering to work on efforts such as residential rain garden installations and stream cleanups. In 2014, with funding from the Gulf of Maine Council on the Marine Environment and the Royal Bank of Canada Blue Water Project, the Hodgson Brook Restoration Project restored 700 feet (213 metres) of urban stream and installed a tree box filter in the Hodgson Brook watershed.

Learn more about this area:

<u>des.nh.gov/organization/divisions/water/wmb/was/hodgson/advocates.htm</u> <u>des.nh.gov/organization/divisions/water/wmb/was/hodgson/index.htm</u>

Thank you to: 21alpine (cache owner), Jeanne and Joseph C Beland, Kevin Lucey (NH Dept. of Environmental Services)

Passport Question:

• Over time, there have been many people, groups and organizations involved in restoring and preserving North Mill Pond. What school is specifically mentioned, on the interpretive panel, for its help in restoration efforts such as reseeding ribbed mussel beds?

The Gulf of Maine Council on the Marine Environment's (GOMC) 2012-2017 Action Plan identifies goals for three broad issues that benefit significantly from regional collaboration:

- 1. Restore and conserve habitat
- 2. Environmental and human health
- 3. Sustainable communities

More information on the GOMC, its partners and its activities can be found at www.gulfofmaine.org



<u>Did You Know</u>: In 1998, the Gulf of Maine Council presented an award to the **Advocates for the North Mill Pond** of Portsmouth for their on-going dedication to the protection, restoration and enhancement of the North Mill Pond estuary, including: an annual shoreline cleanup, salt marsh restoration through grass planting and mussel seeding, water quality monitoring, storm drain stenciling, community awareness and outreach, and publication of the study entitled "The State of the North Mill Pond. In 2004, **Tricia Miller**, Advocates for the North Mill Pond, was given a Gulf of Maine Council award for her numerous contributions to the work of the Advocates for the North Mill Pond (Portsmouth) and other seacoast environmental organizations.

Odiorne Point

Rye, New Hamsphire

Coordinates: N43° 02.459 W070° 42.863

Geocaching.com code: GC15NZJ

Type of Cache: Earthcache*





Please use caution and pay attention to the tides! Predicted tide times and heights:

http://tidesandcurrents.noaa.gov/noaatidepredictions/viewDailyPredictions.jsp?Stationid=8424601

Near Odiorne Point State Park in Rye, is the drowned forest (sunken forest). A forest of trees extended to the east from here to the Isles of Shoals and perhaps beyond. Using carbon dating, geologists have determined that 3,400 years ago the ice-age glaciers had melted enough that the sea-level rose close to its present level, drowning the trees. Trunks and root systems of the trees may be seen today at low tide in the "Drowned Forest" at the southern rim of the park. The roots of

different coniferous trees (including white pine and

hemlock) are visible at most low tides.

Near this location is the **Seacoast Science Center**. Seacoast Science Center is a non-profit marine science education organization located on the New Hampshire coast. Since 1992 the Center's programs and exhibits have informed people, from toddlers to grandparents, about why a healthy ocean is important. Their mission is ocean education. "We educate to motivate. We want everyone to recognize and understand that what we do every day has an impact on the health of the ocean and that ocean health impacts our daily lives. A healthy ocean drives our quality of life today and will for future generations."



www.nhstateparks.com/odiorne.html www.seacoastsciencecenter.org

Thank you to: geogirlo6 and Davidmnh2 (cache owners)

Passport Question:

Look around for a green bench under a red cedar tree on the lawn behind you. Whose name is on the bench?

*Please note: This site is also part of the Great Bay Geocache Passport. Download your copy here: greatbay.org/documents/greatbaypassport.pdf

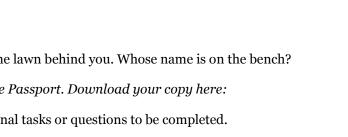
To log this Earthcache, please visit Geocaching.com for additional tasks or questions to be completed.

The Gulf of Maine Council on the Marine Environment's (GOMC) 2012-2017 Action **Plan** identifies goals for three broad issues that benefit significantly from regional collaboration:

- 1. Restore and conserve habitat
- 2. Environmental and human health
- 3. Sustainable communities

More information on the GOMC, its partners and its activities can be found at www.gulfofmaine.org

<u>Did You Know</u>: In 1991, the Gulf of Maine Council presented an award to the **Friends of Odiorne** for their efforts at fundraising and sponsorship of coastal education programs. The University of New Hampshire Maine Docents group also won a Gulf of Maine council award in 2000. The Docents act as field guides and instructors at the Seacoast Science Center in Rye, and the Sandy Point Discovery Center in Stratham on Great Bay



Gulf of Maine Council

on the Marine Environ



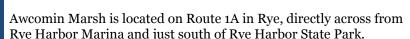
Awcomin Marsh

Rye, New Hampshire

Coordinates: N43° 00.170 W070° 45.145

Geocaching.com code: GCXOJX

Type of Cache: Multicache



The Awcomin Marsh restoration project began in November 2001 and aimed to restore 30 acres of salt marsh. During the scope of this project, fill was removed, appropriate marsh elevations were reestablished, and a new tidal creek system was created. Many people and organizations were also involved in restoring the marsh

The community was very involved in planting the re-vegetation. In the summer of 2002, approximately 30 volunteers, scientists and resource managers worked together to re-vegetate Awcomin Marsh with native plants. The University of New Hampshire's Jackson Estuarine Laboratory spearheaded the re-vegetation effort. Though some areas were re-vegetated with the help of volunteers, much of the marsh is seeing natural re-vegetation by pioneer salt marsh plants such as common glasswort (Salicornia europaea) and Atlantic sea blite (Sueda linearis).



Learn more about this area and it restoration:

des.nh.gov/organization/commissioner/pip/factsheets/cp/documents/cp-11.pdf

Thank you to:

Kevin Lucey (NH Dept. of Environmental Services)

Passport Question:

• The telephone pole immediately south of the Awcomin trailhead is numbered (with metal numbers). What is the three digit number on the bottom row?

The Gulf of Maine Council on the Marine Environment's (GOMC) 2012-2017 Action Plan identifies goals for three broad issues that benefit significantly from regional collaboration:

- 1. Restore and conserve habitat
- 2. Environmental and human health
- 3. Sustainable communities

More information on the GOMC, its partners and its activities can be found at www.gulfofmaine.org

<u>Did You Know</u>: In 1994, the Gulf of Maine Council presented an awared to the **Awcomin Marsh Restoration Project** for its efforts in protecting 100 acres of wetlands by restring tidal flow in a salt marsh.



HDFS Coastal Program

Great Bay Discovery Center

Greenland, New Hampshire

Coordinates: N43° 03.355 W070° 53.801

Geocaching.com code: GC16W4R

Type of Cache: Traditional*



Welcome to the Great Bay Discovery Center, education headquarters of the Great Bay National Estuarine Research Reserve. Come visit this land, where the past meets the present. Walk in the footsteps of the Native People and European settlers who made these shores their home while living off the bounty of the Bay.

While visiting the reserve, know that you are just one of many who have been fortunate enough to benefit from Great Bay's abundant natural resources. The self-guided 1,700-foot boardwalk trail begins and ends in the upland forest. Stop at benches along the way to look for birds, berries and new buds in the changing habitats. Access the shore at the boat ramp to see Great Bay up close; hold a mud-snail in the palm of your hand, listen to the wing beats of a passing flock of geese and imagine the journeys of the old Great Bay gundalow captains (excerpts above taken with permission from The Great Bay National Estuarine Research Reserve geocache passport).



Learn more about this area:

www.greatbay.org/

Thank you to: horseshoe crab (cache owner), Great Bay Discovery Center

Passport Question:

What is the emblem on the end of the boat shed awning?

*Please note: This site is also part of the Great Bay Geocache Passport. Download your copy here: greatbay.org/documents/greatbaypassport.pdf

The Gulf of Maine Council on the Marine Environment's (GOMC) 2012-2017 Action Plan identifies goals for three broad issues that benefit significantly from regional collaboration:

- 1. Restore and conserve habitat
- 2. Environmental and human health
- 3. Sustainable communities

More information on the GOMC, its partners and its activities can be found at www.gulfofmaine.org

Gulf of Marine Council on the Marine Environment Colorates 25 years of action for a healthy associations.

<u>Did You Know</u>: In 2007, the **Great Bay Stewards** received an award from the Gulf of Maine Council for their dedication to the long-term protection of Great Bay by supporting education, research and lasting stewardship of the estuary. The **University of New Hampshire Maine Docents** group also won a Gulf of Maine council award in 2000. The Docents act as field guides and instructors at the Seacoast Science Center in Rye, and the Sandy Point Discovery Center in Stratham on Great Bay

Newbury Marsh

Newbury, Massachusetts

Coordinates: N42° 47.840 W070° 49.373

Geocaching.com code: GC3335C

Type of Cache: Earthcache*



Newbury Marsh, part of Great Marsh, is a complex ecosystem comprised of upper and lower marshes, salt pans and barrier beaches.

Great Marsh is the largest saltwater marsh in New England and the Gulf of Maine and one of the most important coastal ecosystems in northeastern United States. It is part of the largest contiguous salt marsh north of Long Island, New York. It extends from southern New Hampshire down the northern coast of Massachusetts and is fed by numerous river



systems including: Merrimack River, Parker River, Ipswich River, Rowley River and Essex Bay.

The Great Marsh is a globally important foraging and resting spot for migrating birds along the Atlantic flyway. The area supports more than 67,000 shorebirds representing 30 species. The Commonwealth of Massachusetts designated Newbury Marsh an Area of Critical Concern (ACEC) because of its quality and uniqueness as well as the significance of the natural and cultural resources.

Efforts are underway to study the feasibility of eelgrass (*Zostera marina*) restoration in Plum Island Sound which partly protects Newbury Marsh. The area currently faces several challenges, including the threat of *Phragmites australis*, an invasive species that spreads rapidly and competes with native plants. This

fragile environment supports local fish and shellfish industry and provides a recreational paradise for kayaking, canoeing, hiking, boating and birding.

Learn more about this area:

www.whsrn.org/site-profile/great-marsh

Thank you to: roadwanderer (cache owner), Prassede Vella (MA Office of Coastal Zone Management)

Passport Question:

- What type of fish has a catch size limit of 28"?
- What letter corresponds with "Eelgrass" in the list of plants

*Please note: To log this Earthcache, please visit Geocaching.com for additional tasks or questions to be completed.

The Gulf of Maine Council on the Marine Environment's (GOMC) 2012-2017 Action Plan identifies goals for three broad issues that benefit significantly from regional collaboration:

- 1. Restore and conserve habitat
- 2. Environmental and human health
- 3. Sustainable communities

More information on the GOMC, its partners and its activities can be found at www.gulfofmaine.org

Gulf of Maine Council
on the Marine Environment
Celebrating 25 years of action
for a beautily anytroment

<u>Did You Know:</u> The Gulf of Maine Council, through its Habitat Restoration Grant Program, has funded several restoration projects within Great Marsh. In 1993, the **Merrimack River Watershed Council** received an award from the Gulf of Maine Council for its protection of the Merrimack River and its watershed.

Belle Isle Marsh

East Boston, Massachusetts

Coordinates: N42° 23.508 W070° 59.413

Geocaching.com code: GC48HCH

Type of Cache: Traditional



The 241 acre (97 hectare) Belle Isle Marsh is the largest surviving salt marsh in Boston, a true gem in the midst of the large urban center. Belle Isle Marsh exemplifies the type of wetlands that once lined the Massachusetts Bay shore and

showcases plants and wildlife now rare to the Metropolitan area. With saltwater, freshwater, and meadow areas, this coastal marsh is a critical habitat for diverse wildlife and vegetation. Tall reeds provide cover for muskrats, opossums, snapping turtles, and garter snakes, and the grasslands are home to meadow voles, monarch butterflies, and songbirds. The protected waters are nurseries to fish and shellfish and are critical habitat to many salt marsh plants and wildlife rare to the area.

The marsh has a long history of human use. During the 1600s, the marshlands were use as pasture land for livestock and the salt marsh grasses were harvested for hay. By the mid-20th century, parts of the marsh had been filled and developed with a few homes, businesses, industrial structures and a fuel tank farm. The Suffolk Down race track and the Suffolk Downs Drive-in theatre were also were built on filled marshland. In 1986, a substantial wetland reconditioning program was begun.

In the late 1970s, 152 acres (62 hectares) of the marsh was acquired from the Massachusetts Port Authority and established as the Belle Isle Marsh Reservation. The reservation is administered by the Massachusetts Dept. of Conservation and Recreation. The public park, which opened in 1985, allows visitors to stroll along Belle Isle Marsh's winding pathways, sit quietly and enjoy the natural surroundings, or take in the wide ocean view from the observation tower. The park is open yearround from 9:00 a.m. to dusk.



Learn more about this area:

 $\underline{www.mass.gov/eea/agencies/dcr/massparks/region-north/belle-isle-marsh-reservation.html} \\ \underline{friends of belle islemarsh.org/}$

Thank you to: Bumble! (cache owner), Joan Leblanc (Gulf of Maine Council), Prassede Vella (MA Office of Coastal Zone Management)

Passport Question:

- How many steps are there going up the tower?
- How many benches are there between the walking bridge and the tower?

The Gulf of Maine Council on the Marine Environment's (GOMC) 2012-2017 Action Plan identifies goals for three broad issues that benefit significantly from regional collaboration:

- 1. Restore and conserve habitat
- 2. Environmental and human health
- 3. Sustainable communities



Boston Harbor

Boston, Massachusetts

Coordinates: N42° 21.649 W071° 03.004

Geocaching.com code: N/A Type of Cache: Virtual*



Boston has long been considered the first and most important trading post in coastal New England. Beginning with the Northwest fur trade in the 1630s, to the China and East India trades, through the whaling period and Don McKay's famous clipper ships of the 1800s, Boston has been used continuously for trade and commerce in New England.

According to the Massachusetts Water Resources Authority: it was only a little over 20 years ago that Boston Harbor was known as the "dirtiest harbor in America." Today, it's "a Great American Jewel." The \$3.8 billion invested in the treatment facilities at Deer Island have proven to be a great success and the harbor clean-up is widely recognized as one of the nation's greatest environmental achievements.

Learn more about this area:

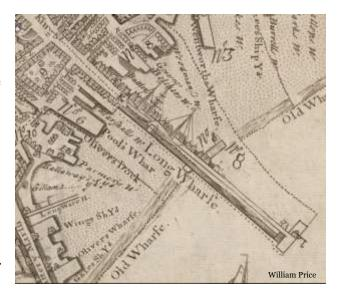
bostonharborislands.org/how-island-cache

Thank you to:

Prassede Vella (MA Office of Coastal Zone Management)

Passport Question:

 Name the oldest—and longest—wharf in America—the historic "nucleus of maritime trade" and take a photo of your gps on this wharf



*Please note: This cache is not part of Geocaching.com. It is part of the Island Cache Program and is part of a separate GeoTour offered by the national park area of Boston Harbor Island.

The Gulf of Maine Council on the Marine Environment's (GOMC) 2012-2017 Action Plan identifies goals for three broad issues that benefit significantly from regional collaboration:

- 1. Restore and conserve habitat
- 2. Environmental and human health
- 3. Sustainable communities

More information on the GOMC, its partners and its activities can be found at www.gulfofmaine.org

Gulf of Maine Council on the Marine Environment Celebrating 25 years of action for a hadfly are transact

<u>Did You Know</u>: In 2001, the Gulf of Maine Council presented an award to **Vivien Li**, who as the executive director of The Boston Harbor Association, has played a defining role in considering all interests while advocating a clean and accessible waterfront, and has advanced educational, marine debris clean-up and beach improvement program

Sandy Neck's Great Marsh

Barnstable, Massachusetts

Coordinates: N41° 43.913 W070° 21.147

Geocaching.com code: GC1058Q

Type of Cache: Traditional





Do not venture into the dunes. Also be careful on the beach during nesting season and watch for Piping Plover

Sandy Neck saltmarsh is characterized by sand dunes and coastal thickets. The beach provides important nesting and feeding habitat for migrating shorebirds and the federally threatened piping plover. Diamondback terrapin turtles also nest and feed in the dunes and saltmarsh. Sandy Neck is managed by the Town of Barnstable.

Barnstable Great Marsh is an integral part of the ecologically significant 3,800 acre (1500 hectare) Sandy Neck salt marsh and barrier beach system. Along with the expansive salt marsh views, the sanctuary features two open ponds, shady oak woodlands, and numerous wildlife. Three species of owls commonly inhabit the sanctuary in winter, and five species of turtles nest there in summer.

Learn more about this area:

www.townofbarnstable.us/Conservation/TrailGuides/HikersGuides/Sandy%20Neck%20Brochure4client.pdf



Thank you to:

Jeepingino, Nuttman and Buddy the Pug (cache owner), Prassede Vella (MA Office of Coastal Zone Management)

Passport Question:

• What is the animal depicted in the lower left hand corner of the interpretive sign about Sandy Neck's Great Marsh? (Hint: see the first sign on the right on the Main Trail)

The Gulf of Maine Council on the Marine Environment's (GOMC) 2012-2017 Action Plan identifies goals for three broad issues that benefit significantly from regional collaboration:

- 1. Restore and conserve habitat
- 2. Environmental and human health
- 3. Sustainable communities

More information on the GOMC, its partners and its activities can be found at www.gulfofmaine.org

Gulf of Marine Council
on the Marine Environment
Celebratiles 25 years of action
for a baddiby assistancest

<u>Did You Know</u>: In 2003, the Gulf of Maine Council's Habitat Restoration Program awarded grants to the **Town of Barnstable** and the **Barnstable County Resource Development Office** for restoration projects at Bridge Creek Salt Marsh and Sesuit Creek.

Cape Cod Tidal Flats

Brewster, Massachusetts

Coordinates: N41° 46.632 W070° 05.593

Geocaching.com code: GC1E67W

Type of Cache: Earthcache*





Please use caution and pay attention to the tides! The ideal time to search for this cache is the 2 hour period beginning 1-hour before low tide and ending 1-hour after the low tide. However, the creeks may still require wading even at low tide. Predicted tide times and heights:

http://tidesandcurrents.noaa.gov/noaatidepredictions/viewDailyPredictions.jsp?Stationid=8447241

Cape Cod is the southern end of the Gulf of Maine. The tidal flats of Cape Cod Bay are a unique environment. It is said that the Brewster Flats are the widest expanse of tidal flats in North America, with only a location in Brazil almost on par. The presence of tidal flats in the coastal environment is very important to shorebirds and wading birds. The invertebrates of the flats provide an abundant food source for shorebirds. Adjacent upland and transitional habitats provide areas for nesting and roosting. Tidal flats are also a source of nitrogen to the ecosystem since the blue-green algae that comprise the algal mat convert atmospheric nitrogen into nitrogen that can be used by other plants.

Tidal flats are made up of three zones: subtidal, intertidal, and supratidal. **The intertidal zone**, also known as the seashore, is the area that is above water at low tide and under water at high tide (in other words, the area between tide

marks). Due to the natural cycles sand channels appear across the flat. Organisms that live in this area are used to various extremes harsh sun when dry in the summer, freezing in the winter, flooded for half the day and wave action moves them around. **The supratidal zone** is the area above the high tide. It is sometimes splashed, but not submerged by ocean water. It is only flooded during spring or storm tides. This zone is divided into vegetated and non-vegetated intertidal mud flats and sand. The non-vegetated part may have algae. The life here must survive fresh water floods from land and salt splashing from the ocean. The organisms are also prey to land animals.



Thank you to: Prassede Vella (MA Office of Coastal Zone Management)

Passport Question:

- Identify at least one type of marine life occupying the tidal flats and submit a photo
- Bonus: Identify the intertidal and supratidal areas using the above info and submit a photo of both

*Please note: To log this Earthcache, please visit Geocaching.com for additional tasks or questions to be completed.

The Gulf of Maine Council on the Marine Environment's (GOMC) 2012-2017 Action Plan identifies goals for three broad issues that benefit significantly from regional collaboration:

- 1. Restore and conserve habitat
- 2. Environmental and human health
- 3. Sustainable communities

More information on the GOMC, its partners and its activities can be found at www.gulfofmaine.org

from the Council's Habitat Restoration Program for salt marsh and creek restoration and monitoring activities.

Did You Know: In 1999, Maria Burks, Superintendent of the Cape Cod National Seashore, received a Gulf of Maine Council award for her recognition of the delicate balance between the social, political and environmental aspects of responsible stewardship. In 2013, the Council also presented an award to Jeremy M. Bell for his exceptional leadership on some of the most complex coastal restoration projects in New England, including the NOAA stimulus-funded Stony Brook Restoration Project in Brewster, MA and the NRCS Cape Cod Water Resources Restoration Project. In 2006 and 2007, the Association to Preserve Cape Cod received grants



Gulf of Maine Council

on the Marine Environment

Disclaimer:

To participate in the Gulf of Maine Council GeoTour, users may register at Geocaching.com, which is a third party website owned operated by *Groundspeak*, *Inc.* which is the primary facilitator for the Geocaching community worldwide. Please be advised that <u>Geocaching.com</u> / <u>Groundspeak</u> Terms of Service (http://www.geocaching.com/about/termsofuse.aspx) and Privacy Statement (http://www.geocaching.com/about/privacypolicy.aspx) applies to your use of these services. The links to <u>Geocaching.com</u> are provided for participation and informational purposes only, and they do not indicate the Gulf of Maine Council's endorsement, sponsorship of, or affiliation with *Geocaching.com* or *Groundspeak Inc.* or content of those websites, including any advertisements that may be posted. The Gulf of Maine Council, nor any individual member or organization of the GOMC or any volunteer who has contributed to this GeoTour, has no control over, makes no representation or warranty and bears no responsibility for the accuracy, legality or content of the externally linked sites.

Any person or entity that participates in the Gulf of Maine Council GeoTour does so at his or her own risk. Geocaching, hiking, backpacking and other outdoor activities involve risk to both persons and property. There are many variables including, but not limited to, weather, fitness level, terrain features and outdoor experience, that must be considered prior to seeking or placing a cache. Be prepared for your journey and be sure to check the current weather and conditions, as well as tide times and heights, before heading outdoors. Always exercise common sense and caution. Cache seekers assume all risks involved in seeking a cache.

Individual geocaches are owned by the person(s) who physically placed the geocache and/or submitted the geocache listing to geocaching.com. This GeoTour uses existing geocaches and assumes that the individuals who have places the geocaches have done so with the knowledge and permission of the property owner and have followed the rules, requirements and guidelines from Geocaching.com (http://www.geocaching.com/about/guidelines.aspx)