

Council Briefing Packet

Version 1
Bar Harbor Regency, Bar Harbor ME → June 15, 2011



TABLE OF CONTENTS

| 1 |
|----|
| 4 |
| 5 |
| 11 |
| 13 |
| 15 |
| 19 |
| 21 |
| 23 |
| 25 |
| 26 |
| |
| 27 |
| 34 |
| 36 |
| |



Wednesday, June 15, 2011 – Bar Harbor Regency, Bar Harbor Maine

| 7:00 AM | Canada and US Association Delegation meeting and Breakfast | | |
|-----------------------|--|--|--|
| 8:30 AM | Welcome, introductions, and overview of objectives for the meeting Kathleen Leyden, Director, Maine Coastal Program/State Planning Office and Council Chair | | |
| 8:40 AM | Consent agenda Council December 2010 meeting summary Committee and subcommittee reports acceptance Approve of provisional July 2011 – June 2012 budget and Contractor Scopes of Work | | |
| 8:45 AM | Understanding the use and influence of publications of the Gulf of Maine Council on the Marine Environment Peter Wells, Dalhousie University Background: text Outcome/Desired Action: text | | |
| 9:15 AM p. 4 | ESIP – Indicator Tools Interactive Session Susan Russell-Robinson, US Department of Interior-US Geological Survey; Kathryn Parlee, Environment Canada Background: Over the past twelve months, several of the first-tier ESP indicators have been completed and data quality checked and incorporated into the Indicator Reporting Tool. Now the tool is ready for prime time – that is ESIP 2.0 where users validate, evaluate, and contribute to improving the tool. Outcome/Desired Action: Please bring your laptop computer to work through features of the tool, so you can answer questions and tell others about the Indicator Reporting Tool. The session provides guidance for Council June meeting discussion. | | |
| 10:00 AM | Break | | |
| 10:15 AM pp. 5-10 | GOMC Communication Strategy Peter Alexander, Talking Conservation; Theresa Torrent-Ellis Background: The Outreach Committee was tasked with developing a Communications "Plan or Strategy" for use in Council activities. Outcome/Desired Action: Communications strategy is approved and recommended for presentation to Council. | | |
| 11:00 AM pp. 11-12 | Coastal Marine Spatial Planning update Tim Hall, Department of Fisheries and Oceans; Betsy Nicholson, National Oceanic and Atmospheric Administration Discussion leaders: Priscilla Brooks, Conservation Law Foundation; Jack Wiggin, Urban Harbors Institute Background: text Outcome/Desired Action: The CMSP Working Group will report to the Council at the June meeting on recommendations they can make to the council about MSP. | | |
| 11:30 AM | Update on the State of the Gulf Coast Oil Spill | | |
| - | Peter Wells | | |



| 1:00 PM pp. 15-18 | Gulf of Maine Council on the Marine Environment Action Plan Kathleen Leyden; Theresa Torrent-Ellis, Working Group Chair Background: Working Group and the Action Plan Working Group lead by the Action Plan Team have diligently spent the last year and a half revising the current Action Plan to reflect the work to be done in the next five years. Outcome/Desired Action: Final Council recommendations for the 2012-2017 Action Plan in particular focusing on the content of the Plan. | | |
|----------------------|--|--|--|
| 2:15 PM pp. 19-20 | Working together: Canadian and US nonprofit combined governance Don Hudson, President, US Gulf of Maine Association; Jackie Olsen, Canadian Representative to the ad-hoc group on combined governance Background: text Outcome/Desired Action: text | | |
| 2:30 PM pp. 21-24 | Exploring ways to enhance regional collaboration Kathleen Leyden Background: The Gulf of Maine/Southern New England region, extending from the Bay of Fundy to Long Island Sound, has a growing institutional infrastructure to address regional and subregional ocean and coastal issues. Participants feel pride and ownership in these organizations, value existing relationships and have a track record of accomplishments. However, human and financial resources to support these efforts and the parent institutions (e.g., government agencies) are declining. There may be insufficient resources (people, expertise, time and money) for them all to prosper. While some interim efficiency measures have been taken, such as joint MOU's between organizations, it may be timely to explore ways to increase collaboration, productivity and to be even more efficient. Outcome/Desired Results: Act on Working Group recommendations to the Council | | |
| 3:00 PM | Break | | |
| 3:20 PM | The New Action Plan Part II – agency priorities and engagement Theresa Torrent-Ellis; David Keeley | | |
| 3:45 PM | The New Action Plan Part III – recommendations for new design and function of web-based document Peter Taylor, Waterview Consulting | | |
| 4:15 PM p. 25 | The New Action Plan Part IV – schedule for the next six months | | |



| 4:30 PM | US Gulf of Maine Habitat Conservation and Restoration Plan acceptance |
|---------|--|
| p. 26 | David Keeley; Peter Alexander |
| | Background: The US Gulf of Maine Habitat Restoration and Conservation Plan and the Nova |
| | Scotia and New Brunswick Needs Assessment: Documenting Habitat restoration and Land |
| | Conservation Programs and Needs are completed. |
| | There is agreement that while the US Plan was created by an external ad-hoc group (and hence |
| | not a publication of the Council) there are possible implementation roles for the Council. (A |
| | briefing memorandum, Options for the GOMC to advance the US Gulf of Maine Habitat and |
| | Restoration Plan, was included in the March WG packet.) The Canadian Association has also |
| | discussed next steps with the Nova Scotia and New Brunswick Needs Assessment. |
| | Outcomes/Desired Results: The Working Group will discuss these two reports and consider |
| | developing recommendations to the Council on next steps. |
| 5:00 PM | Meeting scheduling, closing remarks, and the annual Passing of the Gavel |
| | Kathleen Leyden; Mike Cormier, Assistant Deputy Minister, NB Department of Environment |
| 5:30 PM | Adjourn |



ESIP and the Delivery of Ecosystem Indicators

Indicator Fact Sheets

ESIP was elated to release both its **Aquaculture** fact sheet and **Climate Change** fact sheet during the first two months of 2011. Both fact sheets have been announced at major meetings and workshops since their release.

In addition, the ESIP communication folder, which includes the general ESIP fact sheet and the two specific indicator





fact sheets, has been distributed to nearly 200 people at the recent Ecosystem Health Workshop (Boston, MA), ESIP-NERACOOS Webtools Workshop (Rye, NH), Fishermen and Scientists Research Society Meeting (Truro, NS), and NEIWPCC Nonpoint Source Pollution Meeting (Saratoga Springs, NY).

Up Next: the Aquatic Habitats fact sheet will be released

in Summer 2011 and ESIP's annual Steering Committee meeting.

Demonstration DVD

ESIP has worked with Waterview Consulting, as part of a DFO funded project, to produce a new-improved verson of the "User's Guide" for both the ESIP Indicator Reporting Tool (www2.gulfofmaine.org/esip/reporting) and ESIP Monitoring Map (www2.gulfofmaine.org/esip/map). This new guide takes a more visual approach and walks users through a series of slides that mimic the tools's steps for obtaining information to specific questions. No more reading a plain-vanilla user's guide!

ESIP-NERACOOS Webtools Workshop

ESIP hosted a well-attended webtools workshop with the Northeastern Regional Association of Coastal Ocean Observing Systems (NERACOOS) in Rye, NH. Individuals from the University of Maine, Wells National Estuarine Research Reserve, New Hampshire Department of Environmental Services, USGS, NOAA and many others attended. Evaluations were submitted by nearly every participant with great reviews and suggestions received. Summary notes and the participant list from the workshop are available on ESIP's on-line collaboration webpage: http://www2.gulfofmaine.org/ESIPPlanning/neracoos-esip-webtools-workshop.

Up Next: a second webtools workshop will be held in Canada (location TBD) during Fall 2011



Action Plan 2012-2017: Communication Recommendations

The Gulf of Maine Council on the Marine Environment is guided by a 5-year action plan. Over the past 20-years each plan has identified broad strategic goals and set programmatic priorities and objectives that were scalable based on the availability of funding, time and expertise.

As the Council develops goals and objectives for the next five years (2012-2017) it is timely to consider how we can make most effective use of the new Action Plan. This requires an examination and evaluation of the successes and challenges we have experienced with earlier Action Plans. Further, it involves identifying what is actually achievable with increasingly limited budgets. Finally, and perhaps most importantly, it requires a realistic communications and outreach plan to engage the many organizations, agencies, administrations, and individuals upon whom most of the actual work of implementing the new Action Plan will depend.

COMMUNICATION CHALLENGES (Lessons Learned and Needs Assessed)

Discussions with members and contractors of the Gulf of Maine Council point to a number of substantial internal and external communications challenges encountered during implementation of recent Action Plans. Among these are:

- 1. A lack of sufficient funding and staff time dedicated to the Council and its activities by various participating agencies and the five jurisdictions. Funding support tends to be cyclical and depends on a variety of factors such as the economy and the political climate. Nonetheless, communication with elected officials can have a dramatic impact on the level and timing of funding. Effective communication with decision-makers among participating agencies and organizations could positively affect the allocation of staff and other resources. As we begin implementation of the new Action Plan it will be important to communicate effectively with these two audiences (elected and agency officials), framing our work in terms of the tangible economic, ecological, and social benefits that will result from implementation of the Action Plan.
- **2.** A lack of clarity about specific measurable outcomes. In planning for the outreach and communication components of the new Action Plan it will be critical to establish in advance the projected outcomes and impacts. Further, the Council needs to develop measurement and evaluation criteria and methodologies that are linked to and inform the communication and outreach objectives and tactics.
- **3.** Insufficient connections made between Action Plan tasks and existing mandates of participating agency and organizational members. Since the GOMC does not have its own operational staff and cannot, on its own, carry out most of the tasks identified in Action Plans, it is often dependent upon its participating member organizations to implement the tasks. Thus,



it is critical that as the Action Plan is being developed and implemented there be excellent lines of communication to ensure that the outcomes and tasks identified in the Plan are in close alignment with the priorities already established by Council participants and partners.

4. Inadequate processes and staff time dedicated to planning for turnover and succession within the Council itself (e.g., Councilors, Working Group members, and committees). Recent surveys of Working Group and Council members showed that most did not share a consistent view of the GOMC's mission and work. Key to effective implementation of the next Action Plan—and to the working of the Council itself—will be clear, consistent, and effective communication with new and existing members of both the Council and Working Group, and a more thoughtful and comprehensive approach to planning for succession and orientation of new members.

Promulgation of the Action Plan

Although communication goals, audiences, and tactics will be established for each GOMC *publication, project and program* anticipated by the new Action Plan, we will start with an overarching plan for the Action Plan itself. The communication and outreach plan will have two overarching goals:

- 1) Ensure effective and widespread implementation of the Action Plan, and
- 2) Reinforce the perceived value of the Gulf of Maine Council to its own members and to the organizational heads and elected officials upon whose goodwill the work of the Council depends (by highlighting beneficial impacts of Action Plan *implementation*).

Of these, the highest priority is the first—and this necessarily demands a very strong *internal* communications process, rather than media outreach.

Since GOMC is in the unusual position of "leading from behind" (that is, the Council does not have its own dedicated staff to carry out most projects, but depends on its members and partners to do most of the actual work) the Council should ensure that:

- Action Plan goals and objectives are closely in alignment with the goals and objectives of our member and partner organizations.
- Member and Partner organizations clearly understand how their contributions towards achieving Action Plan goals and objectives will serve their own self-interest.
- Member and Partner organizations are committed to highlighting the new Action Plan and reporting on successes in which they play a part.

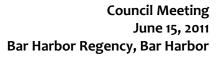


There are three phases of communication efforts needed for the Action Plan:

- 1) Internal Vetting—this will take place through the summer and fall as staff communicate with council members and close partners to ensure that the Action Plan is in alignment and complements Agency and Partner priorities. This will also provide an opportunity to demonstrate to partners the benefits and leveraging of their own missions provided by working with the Council in the implementation of the new Action Plan
- 2) Release of the Plan itself—this will take place in or around December 2011 and will involve a media event in which the economic and ecosystem benefits will be highlighted, with specific anticipated benefits sited for each of the 5 political jurisdictions.
- 3) Outreach to Partners—this will begin with the internal vetting and will continue throughout the 5 year implementation of the Action Plan.

Individual Contact Needed

Past experience has proven that meaningful feedback is rarely offered in response to listserv mailings. Further, the types of tables typically used for summarizing Goals, Objectives, and Action Steps in planning documents tend to be very difficult to wade through—especially when a particular organization's interests or anticipated contributions may be buried in a small segment of the overall plan. Thus, communication with council members and partners will be individualized as much as possible, and tailored to their interests and capacities.









An Introduction to the Gulf of Maine Council on the Marine Environment

Working to protect the Gulf of Maine environment and ensure sustainable resource use by current and future generations

The Gulf of Maine Council on the Marine Environment is an American-Canadian partnership of government agencies, non-government organizations, and business Interests. The governors and premiers of the five states and provinces that border the Gulf of Maine— Massachusetts, New Hampshire, Maine, New Brunswick, and Nova Scotia—created the Council in 1989 as a regional forum to exchange information and engage in long-term planning.

The Councilors are leaders of state, provincial, and federal agencies; non-government organizations; and the private sector. The Council fosters consensus-based

decision-making and collaboration among a wide range of parties with an interest in the Guif. Its meetings are open to the public, and its activities incorporate diverse public input

The Council seeks to address the region's socioeconomic, cultural, and environmental needs without compromising the needs of future generations.
Working in partnership with others, the Council works to
protect the Gulf of Maine environment to ensure sustainable resource use by current and future generations.



onal and commercial uses (see top of page) of the Gulf of I laine are cornerstones of the

Partnership of Public & Private Sectors

Representatives of numerous government agencies, academia, businesses, and non-government organizations participate in the Council and its committees. On an annual rotating basis, one of the three states or two provinces serves as the Secretariat and coordinates

Contract staff located around the region work with the Council and its committees to help accomplish its goals. The Council is supported by non-profit associations in the United States and Canada.

- Council at a Giance

 Established in 1989 as a regional forum to exchange information and engage

- Established in 1989 as a regional forum to exchange information and engin long-term planning.
 Business, government, and non-profit organizations are represented.
 Members from Massachusetts, New Hampshire, Maine, New Brunswick, Nova Scotta, and U.S. and Canadian federal governments.
 Committees focus on habitat restoration, ecosystem monitoring, water quality, sustainable maritime industries, and other topics.
 Focal area: Cape Cod to southwest Nova Scotta including ocean waters, rivers, and coastal lands.
 Website: www.guifofmaine.org

- Council Activities

 Scientific information for management

 Raising awareness about the Gulf
- Connecting people, organizations, and information in the region. Grants and awards
- Conferences and workshops Environmental monitoring



Programs of the Gulf of Maine Council on the Marine Environment

Habitat Restoration Partnership Grants

The Council supports habitat restoration activities that help sustain fishing and other marine-related businesses in the Gulf of Maine. A partnership between the Council and the U.S. National Oceanic and Atmospheric Administration (NOAA) has provided more than \$1.4 million in competitive grants to community-based organizations in Massachusetts, New Hampshire, Maine, New Brunswick, and Nova Scotia. The 56 projects contributed to restoration of salt marshes, rivers, lakes, and other habitats for sea-run fish; shelifish habitats and populations; and shoreland habitats that support clean water.

ore Information: http://restoration.guifofma

Ecosystem Indicator Partnership

The Council is developing ecosystem health indicators for the Gulf of Maine and integrating regional data for a new Webbased reporting system for marine ecosystem monitoring. These indicators focus on coastal development, contaminants and pathogens, eutrophication, aquatic habitat, fisheries and aquaculture, and climate change. Closely related to this Initiative is a State of the Guif reporting program that explains how the Gulf is changing and the implications of these changes on the ecosystem and people.

More Information: www.guifofmaine.org/esip





Crews Install a culvert to restore water flows and fish passage to a tidal basin formerly blocked by a causeway.



Guifwatch is a chemical-contaminants monitoring program organized and administered by the Guif of Maine Council on the Marine Environment. Since 1993, Guifwatch has measured contaminants in blue mussels (Mytilus edulis) to assess the types and concentration of contaminants in coastal waters of the Guif of Maine. It is the only monitoring program in the Guif of Maine to be coordinated across international borders. Guifwatch is coordinated and conducted by scientists and managers from agencies and universities around the Gulf.

More information: www.guifofmaine.org/guifwatch



For more information about the Council: www.gulfofmaine.org



Update: Ad-Hoc Working Group on Coastal and Marine Spatial Planning in the Gulf of Maine Bioregion

Background

In December 2010, the Council hosted a ½ day forum on coastal and marine spatial planning (CMSP) as part of its biannual meeting in Portland, Maine. This event demonstrated significant interest in CMSP among Council members as a tool for use as we consider the future use of the GOM as a bioregion, and led to the establishment of an ad-hoc Working Group. This group was charged with investigating an appropriate role for the GOMC and recommending activities for the Council that could be included in the forthcoming 2012-2017 Action Plan. The core Working Group is co-chaired by Betsy Nicholson (NOAA) and Tim Hall (DFO), and includes members Jack Wiggin (UHI/UMB), Priscilla Brooks (CLF) and Rob Stephenson (RARGOM/DFO), with support by Shannon Dionne (NOAA), Scott Coffen-Smout (DFO) and Glen Herbert (DFO). The Working Group has met by conference call on five occasions, presented an interim report during the GOMC Working Group meeting on March 14-15, 2011, and it is preparing a comparison paper on CMSP approaches in Canada and the United States to inform our collaboration across the border.

Status on Progress

The ad hoc Working Group has provided a forum for sharing information on CMSP developments in both countries through a discussion paper organized around the following topics:

- Comparative summary of CMSP in Canada and the US, including definitions, legislative basis, key elements, and current and planned implementation activities
- Identification of common elements and differences between the two countries to determine minimum criteria for CMSP approaches
- Gap analysis to determine missing elements and priority needs for CMSP in the Gulf of Maine bioregion
- Identification of Council roles and activities to support and advance CMSP, focusing on those things that the Council is uniquely best able to accomplish.

Based on the findings of the December 2010 CMSP forum and work completed to date by the ad hoc Working Group, we have used the following criteria to determine activities that would benefit from the Council's involvement: (a) bioregional in scope; (b) beyond capacity or scope of single organizations; and (c) likely to benefit from a bilateral approach. Activities considered included:

- Identification of bioregional considerations in marine spatial planning and development of bioregional objectives/priorities
- Identification and comparison of existing efforts, approaches etc.
- Identification, engagement or informing stakeholders or the public
- Identification, engagement or consultation with scientific or technical experts
- Evaluation of potential management scenarios on a bioregional basis
- Communication and evaluation of processes, plans or products
- Bioregional level assessments (including data gathering) and data sharing products
- Garnering and/or demonstrating bioregional support from federal, state and provincial governments, non-governmental partners and stakeholders



- Prioritization and communication of specific shared data and research needs in bioregion (e.g., seafloor mapping)
- Recommend how existing transboundary groups (e.g., NERACOOS, GOMMI, RARGOM) could contribute to advancing MSP in bioregion
- Share experiences and knowledge on identification of ecologically and biologically significant areas

Recommendations

The Ad-Hoc Working Group has completed its initial analysis and makes the following recommendations.

- The 2012 2017 Action Plan contain a profile of CMSP in the Gulf of Maine
- The list of potential activities be prioritized and included in the Action Plan either in support of the individual goals or as part of the CMSP profile
- The Ad-Hoc Working Group be established as a standing Cross-Cutting Committee that would evaluate, communicate and promote CMSP as a valuable integrative activity in the Gulf of Maine

Submitted by Ad-Hoc Working Group on Coastal and Marine Spatial Planning, June 15, 2011.



2012-2017 Action Plan: Recommendations for agency and partner consultation

Background

In December 2010 the Council discussed the merits of a public consultation period (e.g., what is it, is it necessary, what do we gain from it, etc.). The following is an excerpt from the Council meeting minutes.

The Council agreed that they would need to see the first draft of the action plan before any public consultation. There was no formal decision made regarding whether to post the draft agenda or just issue items, but the Council seemed to lean towards the issue items. They also agreed that if there is a survey, it should only go out to a targeted audience (e.g. coastal communities, selective industry, NGO's, and universities).

There was discussion about why a survey and its results would be useful. People were concerned about raising the expectations of the survey participants in the decision making process and with regards to its influence on the final action plan. Several responses confirmed that the survey's introductory explanation could sufficiently set boundaries for participant expectations. There were several voiced opinions that the survey would, in the least, help to identify potential new partnerships for the Council and help to get their name out there, always a positive thing. There was some support for making the survey more of an engagement-type process. This would also help to increase public and partnership relations.

There were also several comments about adding the question, "What are we missing?" There was some disagreement about the usefulness of this question.

There was no formal agreement about how to proceed or the methodology of the survey. However, the Council seemed ok with allowing the Working Group to first hash out the action plan this spring and passing it to the Council for review through email, with the possibility of needing a couple of follow-up conference calls before the June meeting.

Possible activities and next steps

On May 24th the Action Plan Working Group discussed the following "consultation rationale" and three steps.

Consultation Rationale

It is timely to ensure Council agencies (e.g., internal audiences) and likely non-profit partners (e.g., external audiences) are aware of the Council and the contents of its emerging Action Plan; are able to identify how the contents of the Plan align with their organization's interests/priorities for the next few years; and are requested to identify pertinent people and resources within their organizations that they currently plan to provide to address respective AP priorities.

Next Steps

- Prepare for consultation (July)
 - The three goals in the Action Plan provide the basis for determining who should be consulted with;



- Identify the sub-themes (e.g., restoration, contaminant monitoring, etc.) within each goal;
- Create a draft template to record the names of organizations, determine criteria to
 establish priorities since the list of organizations will exceed Council's
 outreach/engagement capacity, and apply criteria to determine relative priority (e.g.,
 high/med/low). Examples of criteria include existing relationship with the Council, most
 likely to work on themes with us, etc.
- 2. Conduct consultation (August September)
 - Ask how these priorities in the Plan align with their interests (use the information from the WG inquiry)
 - Identify people's names within the agencies and partners that we have a relationship with
- 3. Assess results (October)
- Review responses and incorporate results as appropriate

Action or outcomes requested

Develop recommendations to the Council on how to proceed with a consultation process

Submitted by the Action Plan Working Group



Gulf of Maine Action Plan: 2012 - 2017

We envision a healthy and resilient Gulf of Maine ecosystem where aquatic life and humans thrive in 2030.

| Goal #1 Protect and Restore Habitats – Coastal and marine habitats and their watersheds are healthy, | | | |
|---|--|--|---|
| productive and resilient | | | |
| Desired Five-Year Outcomes | Activities ¹ | Work Plan Tasks | Evaluation |
| Important, measurable and compelling results the Council can attain in the next fiveyears. | Functions the Council performs (responsible entities are in parentheses). | Discrete things to be done. | Methods to measure outputs and results. |
| Water Quality Protection Increased awareness among decision-makers, managers, and stakeholders about best practices, needs, and the benefits of improved water quality. | Assemble and disseminate existing products describing the impact of land-based activities on water quality and management measures (e.g., BMP's, etc.). Communicate the ecosystem and economic benefits of clean water (Outreach). | Identify existing products and location Create "directory of resources" web page Use GOMT to disseminate information about best practices, needs, and the benefits of improved water quality | Google analytics; conduct pre and post query to document awareness about best practices, needs, and the benefits of improved water quality. |
| Habitat Restoration Increased pace, type, and quantity of habitats restored. | Manage the Restoration Grants Program (Restoration) | Renew partnership with NOAA/NMFS; solicit projects, select, fund, secure non-federal match, assist, manage on-line systems, conduct monthly call, and report on results | Data on the pace, type, and quantity of habitats restored |
| | Facilitate information exchange and foster coordination among restoration practitioners (Restoration) | Maintain Restoration Portal and promote its use; convene monthly inter- jurisdictional discussions, convene the Maine Stream Connectivity Work Group, present restoration re- search/assessment results, organize restoration work- shop/ conference session | Goggle analytics; user satisfaction querys |
| | Communicate the region's top restoration issues and benefits (Outreach) | Use GOMC web site and GOMT to communicate about restoration issues and benefits; raise | Google analytics; GOMT readers query of awareness and action |

-

¹ In performing these activities the Council will do one or more of the following: communicate within the Council, communicate externally with others, foster/promote actions by others and take action itself.



| | 1 | | |
|---|--|--|--|
| | • Support restoration initiatives at various scales (Restoration) | awareness of and support for the GOM Restoration and Conservation Initiative & Plan; make the Partnership's restoration statistics and information on program success more easily accessible • Develop community- and regional-level restoration projects for assessment, feasibility, design, and construction • Support technical needs of GOM Restoration and Conservation Initiative and "plan" | |
| Habitat Conservation Increased use of ecosystembased management approaches. | Inform decision-makers and stakeholders on the uses and benefits of ecosystem-based management approaches and build the capacity of managers (Outreach) Foster coastal and marine spatial planning (CMSP ad-hoc group) Promote the mapping of the seafloor, consistent approaches to data collection, and webbased tools for managers (GOMI) | Prepare materials and use GOMC web site and GOMT to communicate about the uses and benefits of ecosystem-based management approaches TBD Determine priority endusers, assess existing needs assessments, engage users to determine needs, contribute to a catalogue of planned seafloor mapping initiatives, define regional priority areas where maps are required. | Google analytics; GOMT readers query of awareness and action TBD Data on pace of seafloor mapping and end-user testimonials on the use and value of map products to decision-making. |
| | Promote information exchange on the effects of a changing climate (Climate Change Network CCN) | Develop and disseminate a routine e-correspondence tool for decision-makers (e.g., local, state, provincial and federal representatives, non-profits, legislative staff, etc.) engaged in climate change issues. Use existing communications tools (e.g., GOMT, etc.) and integrate/adapt existing materials | Query recipients on the value of the information exchange |



| | | (e.g., CZMA Climate Change, Coastal Hazards E- News from NOAA, etc.) | |
|--|---|---|--|
| human and ecosystem healt | | nvironmental conditions in th | e Gulf of Maine support |
| Monitoring Increased knowledge of and awareness about environmental conditions in the marine environment. | Manage Gulf Watch Program (Gulfwatch Committee) | Collect, analyze and report on contaminants in Blue Mussel tissue (and new analytes) | Query of end users to assess increased knowledge and awareness Query of end users to assess increased knowledge and |
| | Foster region-wide aquatic habitat monitoring (Habitat Monitoring) | Produce web-based tools that synthesize data on habitat condition and make information available to resource managers, decision makers, and the public in a useful format | awareness |
| | Communicate about existing monitoring activities, gaps and part- nership opportunities (Outreach) | Prepare and disseminate articles in the GOMT | GOMT readers report increased knowledge and awareness |
| Ecosystem Health Indicators and Reporting Increased awareness about environmental trends; increased capacity of managers to address regional issues. | Produce and disseminate ecosystem indicator products that are responsive to manager's needs (ESIP) | Complete production of Tier One indicators; review and select Tier 2 indicators, improve current web tools, engage in the regional indicators community of practice, participate in conduct formal web tool usability studies and enable ESIP's primary audience to use ESIP products and services to address their policy, planning and regulatory needs; broaden awareness and communicate with ESIP's primary and secondary audiences about ESIP products and services; support State of the Gulf Reporting Initiative | Query of ESIP's primary audience (e.g., federal, provincial, state and local government representatives with policy, planning, monitoring/assessment and regulatory mandates to: manage fresh, estuarine and marine water quality; and manage coastal and marine resources/environments (e.g., fisheries, land use, etc.) |
| | Produce State of the Gulf information, describe the use and influence of indicators and SOG materials (SOG) | Complete five remaining theme papers; conduct communications campaign, assess use and influence of SOG products | Query primary audience on use and influence of SOG materials |



| Climate Adaptation Increased awareness of the impacts of a changing climate among decision-makers and key stakeholders. Increased awareness by the | Facilitate the exchange of innovative approaches used by CAN/US regional adaptation initiatives (CCN) | Engage climate change practitioners in creating and implementing a climate change "exchange" (see above) | Query decision-makers and key stakeholders about changes in awareness |
|---|---|--|--|
| region's communities about the need to work together to respond to a changing climate. | Provide decision-makers with information to better prepare and recover from natural disasters such as storms and sea-level rise (CCN) Coastal Communities – Co | Develop consistent StormSmart Coasts web- resources throughout the region including the sharing of municipal adaptation approaches mmunities have the understa | Google analytics; awareness querys of municipal leaders Inding and capacity to adapt |
| to change | | | |
| Environmental & Resource Stewardship Increased awareness at the community level about the environment and the sustainable use of resources. | Engage partners and facilitate region-wide information exchanges (e.g. socio-economic evaluation, land-use planning, CMSP, non-point source reduction, working waterfronts, community value criteria, local green economy initiatives, etc.) (SICC) | Facilitate and/or host workshops, webinars, and other learning sessions that support knowledge building and capacity building | Measure attendance at learning events; Query of participants |
| Renewable Energy Increased regional dialogue on marine renewable energy development by practitioners. | Support region-wide information exchanges (e.g., sharing of energy policies, practices, technologies etc.); (Outreach) | Facilitate and/or host workshops, webinars, and other learning sessions to support the exchange of policy approaches and ideas | Measure attendance at learning events; query of participants; query GOMT readers |



Associations of CA and US Delegates to the Gulf of Maine Council on the Marine Environment: Working together to provide US and Canadian nonprofit combined governance

Background

In response to growing recognition from Councilors and Working group members about the need for: 1) greater Council direction in financial and organizational matters; and 2) more time at the Council table for policy-related discussions and dialogue, an ad-hoc group of CA and US Councilors, WG members, and contractor support have developed recommendations for improved collaboration between the Association of US Delegates to the Gulf of Maine Council on the Marine Environment and the Association of Canadian Delegates to the Gulf of Maine Council on the Marine Environment (CA and US Associations).

This effort was reported on in the Consent Agenda for the December, 2010 Council meeting and the past three Working Group meetings. The purpose of this effort was to recommend an arrangement that would enable the US and CA Association to collaborate on carrying out Gulf of Maine Council on the Marine Environment (GOMC) directives. The plan has been to propose a method that allows for the non profit/charitable organizations to streamline business operations and unify efforts to compete more effectively in the current funding environment. In addition, the intention has been to set up a stronger joint US-CA Association that could help the GOMC become more strategic about carrying out the new action plan.

Recommendation

Form a bi-national membership to the US Association Board of Directors (New Board). This New Board would not supplant the Canadian board which would remain in operation and continue to collect and transfer funds to the US Association. However, this New Board would be the primary board supporting the Council. This Board would focus on financial management, review of audits, supporting development work and overseeing general contracting procedures. The Board would report to the GOMC on a regular basis. The New Board would:

- Remain a 501(c) 3 nonprofit organization in the United States.
- Have approximately 14 members appointed by the GOMC. Membership would be 3/5 US and 2/5 Canadian (due to number of jurisdictions).
- Be made up Council members or their designee from provincial and state agencies, non-government organizations and the private sector. Federal representatives would be invited to sit in on board meetings, but would not be voting members.
- Have a CA and US Representative from the New Board participate in the Management and Finance Committee.

Actions/Considerations

 Items needing legal assistance include changing US Association bylaws to allow for CA membership, reviewing the governance structure, nominating procedures and the relationship between the two Associations.



- Either a "doing business as" or actual name change could be made such as The Association of Delegates to the Gulf of Maine Council on the Marine Environment or the Gulf of Maine Association.
- Determining expanded roles for board members.
- Reviewing the role of the Executive Director.

Proposed next steps (Funding or in-kind time-dependent)

- Hold a conference call in July/August with the ad-hoc group of Canadian and US Association representatives that have formed this recommendation to determine next steps.
- Make changes to the US Association bylaws to include the Canadian representation and name change.
- Prepare a recommendation to Council in December, 2011 for establishing Board membership.
- Began holding conference calls with the New Board in January/February, 2012.
- Determine frequency of meeting, board member and Executive Director roles.

Action or outcomes requested

Approval of the recommendation.

Submitted by the ad-hoc group - Don Hudson, US Association Board President, Jackie Olsen, Environment Canada, Rob Capozi, New Brunswick Environment, Justin Huston, Nova Scotia Fisheries and Aquaculture, Ted Diers, New Hampshire Department of Environmental Service, Theresa Torrent-Ellis, Maine State Planning Office with contractor support from Cynthia Krum, US Association Executive Director.



Exploring ways to enhance regional collaboration

Synopsis – The Gulf of Maine/Southern New England region, extending from the Bay of Fundy to Long Island Sound, has a growing institutional infrastructure to address regional and sub-regional ocean and coastal issues. Participants feel pride and ownership in these organizations, value existing relationships and have a track record of accomplishments. However, human and financial resources to support these efforts and the parent institutions (e.g., government agencies) are declining. There may be insufficient

resources (people, expertise, time and money) for them all to prosper. While some interim efficiency measures have been taken, such as joint MOU's between organizations, it may be timely to explore ways to increase collaboration, productivity and to be even more efficient.

Situation – Examples of issues and concerns that have been raised over the past few years include:

 Multiple regional and sub-regional organizations have similar missions and engage many of the same people. These organizations have varying geographic scopes.

| Missions & People | Limited overlap of group missions | Significant overlap of group missions |
|---------------------|---|--|
| Limited overlapping | NEFMC RARGOM/BoFEP | NEP/LIS/ACAP NFRR |
| people | TWINGOIN, BOI EI | RI - RBW |
| Significant | NERACOOS | GOMC |
| overlap of | GOM Science | NROC |
| people | Council | RCOM |
| | NEODP | |

- Several organizations emerged in the past 5-7 years to address specific aspects of ocean management and a new "regional planning body" will be formed soon by the US National Ocean Council for ocean planning from CT-ME
- Many of the organizations lack legal mandates (i.e., no legislative imperative to act) which affects participation and the ability of participants to focus adequate time and resources on efforts, etc.
- There is insufficient, high-level political support (i.e., mid-level managers are engaged but Governors, Premiers and cabinet members may be only vaguely aware and may place emphasis on other, competing interests).
- There are anecdotes but few evaluations of outcomes that document results of some efforts. Absent this data, it is increasingly difficult for members to sustain (or increase) their resource commitments.
- Federal and state/provincial agency equality in decision-making is a hallmark.

Options – Potential responses to this situation are numerous and span a continuum from incremental fixes to systemic change/organizational mergers.

Possible next steps

- 1. NERACOOS (May 10th), NROC (May 19th), and GOMC (June 15th) arrange for discussion of the situation at their spring meetings and determine if they want to explore these issues in greater detail. If so, each designates three delegates to represent their interests in preliminary discussions and to report-back with options.
- 2. July September An independent, neutral facilitator (provided by contract through the Maine State Planning Office) organizes, leads and records 2-3 conference call discussions of the delegates; reviews and summarizes seminal reports that would inform these deliberations; conducts a limited



- number of phone interviews with key individuals; offers some organizational options for the delegates to refine; and prepares a report to the organizations for their consideration.
- 3. September October Delegates report-out to their respective organizations and determine if there is interest in continuing the deliberations.



Memorandum of Understanding

Northeast Regional Ocean Council & Gulf of Maine Council on the Marine Environment February 2010

Earties

The Northeast Regional Ocean Council (NROC) is a U.S. state and federal partnership with the goal of engaging in regional protection and balanced use of ocean and coastal resources. NROC's coordinated approach reaches across state boundaries from Maine to Connecticut to find and implement solutions to the region's most pressing ocean and coastal issues.

The Gulf of Maine Council on the Marine Environment (GOMC) is a U.S.-Canadian partnership of government and non-government organizations working to maintain and enhance environmental quality in the Gulf of Maine to allow for sustainable resource use by existing and future generations. The Council represents a unique non-regulatory forum for bi-national discussion on environmental issues of shared concern.

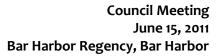
Overview

Our organizations have a shared interest in the wise management of coastal and ocean resources for the benefit of current and future generations. Further we have a common geographic focus around the Gulf of Maine and shared priorities around a healthy and resilient coastal and ocean ecosystem. As such we have a strong interest in collaborating with each other and leveraging human and financial resources to the benefit of our shared ecosystem.

Methods of collaboration

Our organizations agree to partner on the following:

- Coordinated strategic planning As each organization prepares and/or updates its long-range plans it will ensure strong consultation occurs to capitalize on opportunities and minimize redundancies. We understand how our missions are intertwined and will work cooperatively to implement them, including the pursuit of joint work plans where appropriate. We commit to substantive and orgoing dialogue. We will be mutually supportive, responsive to requests for assistance and solicit advice from each other as needed. In this way we will sustain a durable and effective working relationship.
- Ecosystem Health Activities Healthy ecosystems is a shared priority for both organizations. On an annual basis the organizations will assess their planned ecosystem health activities and identify a point of contact (POC) for purposes of maintaining communication and sharing information and lessons learned. The designated POCs will identify opportunities for collaboration in the Gulf of Maine region as well as opportunities to transfer ideas to their broader geographies of Southern New England and the Canadian Maritimes.
- 3. Climate Change Activities The economic, social and environmental effects of a changing climate are another shared priority. Both organizations are working on climate change policy, communications and technical assistance. On an annual basis the organizations will designate a point of communication that will identify opportunities for collaboration in the Gulf of Maine region as well as opportunities to transfer ideas to their broader geographies of Southern New England and the Canadian Maritimes.
- Joint projects Subject to available funding, the organizations will jointly support projects of shared interest that are identified during the development of each organization's annual work.
- Progress reports The organizations will periodically report to their respective boards on progress in implementing this MOU and solicit suggestions for other collaboration opportunities.
- Fund development and management When appropriate the organizations will work
 cooperatively on funding requests to ensure an integrated, seamless approach. In addition, the
 Association of US Delegates to the Gulf of Maine Council on the Marine Environment, when





requested by NRDC, may assist that organization by receiving, disbursing and accounting for funds that the organization receives.

Duration and termination of Agreement
The duration of the agreement will be for one year. Renewal will be automatic unless specifically terminated. Amendment of the agreement may be made at any time, by signature of both parties. Termination of the agreement may be initiated by either party in writing with a notice period of 30 days.

Northeast Regional Ocean Council

W. mald Wa

Council on the Marine Environment

Association of US Delegates to the Gulf of Maine Council on the Marine Environment (for fiscal purposes only)



Finalizing and Releasing the Action Plan: May 2011 to March 2012 schedule

Background – The Council's intent is to release the 2012-2017 Action Plan at its December 2011 meeting in New Brunswick. To meet this deadline the following needs to occur.

| Months | Activity | Lead/Support |
|----------|--|----------------|
| May | 1. Produce draft 2007-2012 "accomplishments" summary & circulate to | Matt |
| | GOMC, WG and Committees for comment | |
| | 2. Provide instructions and solicit committee input by May 15 th on | David/Matt |
| | illustrative/proposed work tasks | Day id /Theres |
| | 3. Action Plan alignment with Council priorities Disseminate instructions to WG to use project Excel sheet to align agency priorities | David/Theresa |
| | with proposed Council activities (WG members bring results to June | |
| | meeting) | |
| | 4. Prepare WG and Council meeting materials (e.g., updated Action Plan | David/Theresa |
| | table to include columns for evaluation and responsible entity, | · |
| | revised Watch List, Public consultation recommendations on draft | |
| | plan, sketch for Action Plan rollout strategy in 1 st quarter of 2012 | |
| | 5. Convene May 24 th (9:00 AM) APWG conference call | Theresa |
| June | GOMC approves AP content; discusses initial presentation/design ideas | Theresa |
| | and production schedule; receives WG recommendations for draft roll- | |
| t. d | out strategy | N 4 O F |
| July - | Clarify committee implementation roles and recruit/fill gaps Finalize Action Plan production plan (writing, layout, etc.) | M&F Theresa |
| August | 3. Convene APWG calls July 19 th and August 23 rd | Theresa |
| Fall | Use draft Plan to conduct internal agency engagement/securing buy- | WG members |
| l an | in; | WG members |
| | 2. Begin collaboration discussions with regional partners (e.g., this is | TBD |
| | what we want to work on, how do you want to be involved, what can | |
| | you contribute, etc.) | |
| | 3. Provide final materials to writing and layout team; Amend/adapt | Writing team |
| | current AP introductory and supporting materials for new Plan | |
| | create "elevator speech" about the plan, relevance to agency objectives, | |
| | etc.; | Th /D |
| | 4. Develop communication/rollout strategy including AP web site | Theresa/Peter |
| October | 5. Fall Working Group meeting1. Complete final writing of the plan and proceed to layout | WG |
| Jetobei | Governors/Premiers update/heads-up | WG |
| December | Release 2012-2017 AP in New Brunswick & in each jurisdiction | NB Secretariat |
| Jan - | Commence communication and rollout strategy | Outreach |
| March | 3 , | Committee |



Northeast Great Waters Initiative

Background

- Habitat restoration is a priority in the Council's 2006-2011 Action Plan and over half of the Council's annual budget supports on-the-ground habitat restoration activities.
- December 2010 marked the completion and public release of the US Gulf of Maine Restoration and Conservation Plan—a needs assessment for the states of Maine, New Hampshire, and Massachusetts. The document can be located at http://www.gulfofmaine.org/gomrc/
- The "plan" focuses on four major issue areas: water quality (waste and storm water infrastructure), fish and wildlife habitat, adaptation to climate change, and long-term science, planning and communications.
- The Association of US Delegates to the Gulf of Maine Council served as fiscal agent for this initiative and many members of the Working Group participated in various ways
- Concurrently, Rhode Island reconfigured its "Bays, Rivers and Watershed-wide Plan" to match the Gulf of Maine plan's format, and quantified the needs. The provinces have also completed an assessment of restoration programs, needs and priorities.
- Together, the two state-based plans identify over \$4 Billion in short-term (five year) need for the US northeast coastal region.
- The US Congress is now considering the need to implement the Gulf of Maine and Rhode Island plans. Staff for Rep. Chellie Pingree has drafted legislation for that purpose. Similar legislation is taking shape in the US Senate.

Possible activities and next steps

Although the current economic climate in DC makes significant funding to implement these plans unlikely in the short term, there is a strong argument in favor of passing a bill that would formalize greater cooperation and collaboration among relevant agencies in order to maximize efficiencies in the expenditure of tax-payers' money. Possible Council activities include:

- Share information about the US Gulf of Maine plan among relevant partners in both countries so that all agencies are aware of the plan and the need for implementation.
- Stay informed: request information from Senator Collins and the rest of the Gulf of Maine delegation about status of implementing legislation.
- Prepare articles in GOM Times and on website about the plan(s), the economic and environmental benefits of restoration, and ways to get engaged in promoting the need for restoration.
- Integrate the plan(s) into the new GOMC Action Plan and highlight habitat restoration and conservation needs in the Council's communications strategy.

Submitted by Peter Alexander • peter@peteralexander.us



GULF OF MAINE COUNCIL ON THE MARINE ENVIRONMENT EVALUATION OF SURVEY AND ASSESSMENT MATERIAL

MATERIALS PREPARED FOR THE MARCH 2011 WORKING GROUP

A primary of objective of the Gulf of Maine Council on the Marine Environment's (GoMC) Action Plan Working Group (APWG) throughout the 2010-2011 Maine Secretariat year was the development of a new five year action plan for a period encompassing 2012-2017. A key step to the development of the new Action Plan is the analysis of workshops, reports, and evaluation materials produced by the Council between 2006-2010. The Maine Secretariat was asked to review these materials, document the results and identify lesson-learned that might inform the development of the new Action Plan.

To accomplish this, the Maine Secretariat reviewed the following materials:

- Publications of the Gulf of Maine Council on the Marine Environment and Their Use; Cordes, MacDonald, and Wells, 2006*2.
- The Evaluation Strategies for Short-Term Outcomes in the Gulf of Maine Council on the Marine Environment's 2007-2012 Action Plan; Eastern Research Group, 2008*.
- Evaluations of the GoMC's 2005-2006 and 2006-2007 Action Plan Grants*
- A summarized collection of Subcommittee Accomplishments between 2006-2010*

I. Recommendations

In an effort to summarize both recommendations made and actual objectives achieved, this report will first discuss recommendations made throughout the several attempts at documentation and evaluation. Please see Table 1 below for a brief summation.

² *Denotes that product is available on the Gulf of Maine Council Website: <u>www.gulfofmaine.org/council/publications</u>



TABLE 1: Recommendations Made to the Gulf of Maine Council

| RECOMMENDATIONS MADE BY: | COUNCIL'S DESIRED OUTCOME | RECOMMENDATION |
|----------------------------------|---|--|
| Eastern Research Group (ERG) | Coastal lawmakers have a greater understanding of how to minimize adverse effects of land-based activities on the coastal environment. | Conduct a web-based (email) survey of coastal lawmakers |
| 2. ERG | Organizations working to conserve coastal lands have an increased understanding of the need to restore and monitor regionally significant coastal habitats. | Obtain agreements from the core group of organizations and then collect data annually from those groups. |
| 3. ERG | Local, non-profit, and corporate sources are aware of the need to increase funding for the restoration of regionally significant coastal habitats on public and private lands. | Perform a survey (phone or email) of in-scope local, non-profit, and corporate sources. |
| 4. ERG | Coastal lawmakers, decision-makers, and managers working at the Gulf of Maine scale have an increased understanding of how to apply ecosystembased management to conserve and protect Gulf of Maine habitats and resources. | A web-based survey of coastal lawmakers. A survey of another group (besides coastal lawmakers) that would fit the definition that GOMC develops under Step 1 of this measurement activity. (Survey implementation mode to be determined.) |



| 5. ERG | Coastal lawmakers have increased knowledge about the need to reduce releases of priority pollutants that affect the Gulf of Maine | A web-based survey of coastal lawmakers. |
|---|--|---|
| 6. ERG | Adults living in coastal communities of the Gulf of Maine have increased awareness about how their lifestyle choices affect the condition of the marine environment. | A phone survey of adults living in coastal communities. |
| 7. ERG | The level of participation in Council activities by marinedependent industry representatives is increased. | GOMC should track nominations/applications for the sustainability awards program. |
| 8. Publications of the GoMC and their Use (PGoMC) | Difficulty establishing and maintaining consistent publication practices and to keep good records of what has been published | S.1 Centralized oversight of publications Assign responsibility for oversight of publications to a single person or office. When publications are prepared by various people or groups, this authority would check that bibliographic information is included and consistent, and that plans for publicity and distribution are adequate. Assemble and maintain a central collection of all print publications. Check the collection at the Maine State Planning Office for publications which have been missed in compiling the lists in this report. S.2 Creating new publications Develop guidelines for authors and editors to follow when preparing new publications Post the guidelines on the GOMC website. Include all the information needed to describe the publication accurately: Title. Author(s). Publication date. Publisher. Place of publication. ISBN (International Standard Book Number) (See Appendix E) and/or ISSN (International Standard Serial Number) (See Appendix E) If there is a title page, ensure that the information is consistent with that on the cover. Libraries use information from the title page for catalogue records, since the cover may be damaged or replaced. |



| • | If a recommended citation format is included, ensure that it agrees with the |
|---|--|
| | details found on the title page and cover |

- o Inaccurate citations make it difficult to locate a cited item in library catalogues or other sources.
- If an electronic version of the publication will be put on the GOMC website, note that information in the printed report.

5.3 Promoting awareness of new publications

- · Continue to provide initial publicity through press releases, the GOMC website and Gulf of Maine Times.
- · Provide on-going awareness by sending copies to libraries and indexing services (see below).
- Continue to send copies to individuals and organizations already on distribution lists.
- · Continue to distribute new fact sheets with copies of the Gulf of Maine Times.

5.4 Distributing copies of publications to libraries

- Develop or update the list of libraries in each jurisdiction that should receive copies of new publications. The list should include
 - Library of Congress.
 - Library and Archives Canada.
 - Provincial and state legislative libraries, and state and provincial
 - o Libraries of departments, agencies and businesses that are represented by Council members.
 - Public and academic libraries.
 - o Other special libraries with environmental concerns, e.g.:
 - Environmental NGOs
 - Environmental engineering companies
- Identify relevant libraries using directories, e.g.:
 - o Maine Library Directory ("Generate Library Lists" may be useful) msl1.ursus.maine.edu/statsnew/searchn.cfm

 - Massachusetts Library Directory (may not be complete) www.mlin.lib.ma.us/libraries/directory/index.php
 - o New Hampshire: Directory of NH Libraries (search or pdf list) www.oit.nh.gov/libdir/
 - Nova Scotia Provincial Library's Directory of Libraries dnsl.ednet.ns.ca/

 - The most recent New Brunswick directory is too old to be useful. (Directory of New Brunswick Libraries, 9th ed. 1996; print only)
- Contact newly identified libraries to assess interest in receiving new or existing GOMC publications.
- Review and update the distribution list periodically (annually recommended).
- Evaluate the intended audience of each publication to determine how widely it should be distributed.



| 5.5 | Ind | ex | ing | serv | ices |
|-----|-----|----|-----|------|------|
|-----|-----|----|-----|------|------|

- Contact the national partners of ASFA⁵ to arrange inclusion of as many GOMC publications as possible.
 - American partner:
 - Ms Janice Beattie

National Oceanic and Atmospheric Administration (NOAA)
Library and Information Services Division
NOAA Central Library (SSMC3, 2nd floor),
1315 East -West Highway
Silver Spring, Maryland 20910, USA
Tel. (1) 301 713 2607 ext 139 / Fax: (1) 301 713 45 98

Tel. (1) 301 713 2607 ext 139 / Fax: (1) 301 713 45 E-mail: <u>Janice.Beattie@NOAA.gov</u>

Canadian partner:

 Mr Émil Daniel / (Ms Charlotte McAdam, ASFA input) Fisheries and Oceans Canada Library Policy and Services 200 Kent Street, 7E244 Ottawa, ON, K1A 0E6, Canada Tel. (613) 993-2926 / Fax: (613) 990-4901

E-mail: daniele@dfo-mpo.gc.ca / mcadam@nbnet.nb.ca

- Recommend GOMC publications for inclusion in the new Web Citation Index being created by Web of Science publishers Thomson ISI.
 - Send e-mail to their help desk: ts.support.americas@thomson.com

5.6 Electronic distribution of new publications

- Make an electronic version of each publication available on the GOMC website in pdf format.
- Include each publication in the searchable KnowledgeBase.
- · Check each pdf for completeness. Mistakes can happen:
 - In the course of this project, we noticed and reported to the GOMC webmaster that the pdf of the 2001 nitrogen workshop report was missing fourteen pages. We later found a complete pdf on the Cooperative Institute for Coastal and Estuarine Environmental Technology (CICEET) website, and the incomplete copy on the GOMC site has now been replaced.
- Consider creating a "home printer friendly" version of publications with less use of background colour, to reduce the time and expense of printing.
- Consider adapting the information in pdf formats to HTML format, as was done
 with the Mapping the Undersea Landscape fact sheet.
- Include identifying information in conference documents posted on the website, to provide context and credibility.



| 0 | Search engines may link directly to the pdf document which means a | |
|---|--|--|
| | searcher does not see the context for the document. | |
| 0 | Include at least a title, author(s), date and conference title. | |
| 0 | Many background documents from the Northeast Coastal Indicators | |

Workshop and the Atlantic Northeast Coastal Monitoring Summit only

5.7 Online directories


- The People Finder, NGO Directory and Environmental Monitoring Program Locator appear only online.
 - These directories rely on people updating their own entries, but many are unlikely to do this without reminders.
 - o Outdated entries remain, e.g.:
 - John Leefe MLA, was last a member of the NS Legislative Assembly in 1999.
 - David Nathan Alward and Paul Robichaud are both listed as the New Brunswick Minister of Agriculture, Fisheries and Aquaculture. (Mr. Alward is the current minister).
- · Make regular efforts to update online directories.
 - E-mail reminders could be sent where addresses are available, but many entries do not include addresses.
- Automatically add a "last updated" date to each entry when it is created or changed.
 - o An old date indicates that the information may be inaccurate.
 - When there is more than one entry for a person or an organization, users can select the most recent one.
 - If no date information is available, display "updated before..." (using the date when recording of dates begins)

5.8 Other website recommendations

- Post the publication list on the GOMC website, preferably in database format, to make it readily available.
 - While draft versions have been included in the publication list in this report, it may be appropriate to omit them from the version posted on the website.
- Regularly update the database with information about new, or newly discovered, publications
- Make as many publications as possible available through the website.
 - Older publications could be scanned and posted to the web.
- People come to the site with varying ideas or uncertainty about what they want and how they might find it.
 - Make it easy to find each publication by providing links from several reasonable pages in the website.
 - Apply usability testing; asking even a few people to find some information on the website, may suggest appropriate improvements.



| Provide additional resources for website quality control and development of new content. |
|---|
| 5.9 Gulf of Maine Times |
| Improve access to the website content: Add search facilities (a Google "Search this site" box) to the Archives webpage. (Home pages of issues since Spring 2004 have search boxes.). Include a link from the Archives page to the current issue, so users can get back to the current issue. Make the Archives page more attractive. (Libraries may choose to link from their catalogues to that page, rather than the home page.). Consider adding a few keywords describing the contents of each issue beside each link on the Archives page. Consider including Times articles in the KnowledgeBase. Obtain an ISSN (International Standard Serial Number) for the Times See Appendix E for details. Include the ISSN in each issue, on the front page or masthead. Have the Gulf of Maine Times indexed by commercial services. Indexes are available online through public, academic and special libraries. The indexes could include searchable full text copies of the Times. Contact will be established between the editor of the Times, and the publishers of indexes such as: Gale Infotrac: CPI.Q (Canadian Periodicals Index) and General Reference Center ProQuest: Research Library EBSCO: Canadian Reference Centre and Environment Index. Include all content from the print version in the online version: Print "ads" for GOMC publications on the Resources page are missing from the online Resources section, e.g.: Marine Habitat Primer (Winter 2004, Spring 2005) A collage of publications (Summer 2005) Habitat restoration portal & Gulfwatch mapping tool (Fall 2005). Other "filler" items from the Calendar/Resources page could be added to Gulf Log, e.g.: |
| Fundy Baykeeper project photo and text (Summer 2004) Historic photo of beached dolphins (Spring 2006) |
| The Gulf of Maine Watershed Map, and lists of Council members and contact people, are found on the last page of each print issue, but not in the electronic version, Perhaps the link to the main GOMC site is sufficient. |
| 1 office the first to the main come one to definition. |







Gulf of Maine Council Fund Development: July 2009 to March 2011

This table summarizes proposals and other fund-raising initiatives that the Council's Fund Development Coordinator organized between July 2009 and March 2011 (21-months, FY 10 and 9 months of FY 11). The Council's fund development priorities for this period included: Climate Change, ESIP, GOM Times, IT, and Habitat Restoration. Total funds raised were \$128,750, total inkind services negotiated were \$16,000 and expenses were \$67,077. The return on investment for this period exceeds 2:1. There is close to \$600,000 in pending proposals awaiting action by six funders.

| Purpose | Funding Source | Amount Funded 7/1/2009- 3/31/2011 | In-Kind 7/1/2009- 3/31/2011 | Amount Not Funded | Amount Pending for FY 12 | Comments |
|--|--|--|-----------------------------------|-------------------------|--------------------------------|--|
| Gulf of Maine Times | NB Environmental Trust Fund | | | \$28,000 | | Huntsman Marine Science Center & GOMC developed joint proposal |
| | Annual Donations: \$500 level - Mass Ocean Partnership, Chewonki, UMass Boston \$1000 - \$1500 Level - CLF, Census for Marine Life, EC, NERACOOS, TNC, Fundy National Park \$2000 Level - Northeast Consortium, DOI/NPS, DFO, MSPO | \$16,225 | | | \$16,225 \$100,000 | Three levels of donations and benefits from \$500 to greater than \$2,000; expectation these are ongoing annual contributions; one-on-one solicitation; Environmental Education proposal to EPA. Approximately \$10,000 will be used for the GOMT, remaining \$90,000 is put in this category since it is education based. |
| | Foundation Support: NH Charitable Foundation, Maine Community Foundation Cox Charitable Trust | \$13,500 | | | | |
| Total - Gulf of Maine Times | | \$29,750 | | \$28,000 | \$116,225 | |
| Total Habitat Restoration Partnership | Foundation Funding: Maine Community Foundation NH Charitable Foundation Cox Charitable Trust | \$6,170 | | | | Secured matching funds for the Council's restoration coordinator |



| Purpose | Funding Source | Amount Funded 7/1/2009- 3/31/2011 | In-Kind 7/1/2009- 3/31/2011 | Amount Not Funded | Amount Pending for FY 12 | Comments |
|--|---|--|-----------------------------------|-------------------------|--------------------------------|--|
| Total Restor- ation and Conservation Plan | Foundation Funding: NH Charitable Foundation, Maine Community Foundation Cox Charitable Trust | \$77,830 | \$10,000 | | | DFO provided \$10,000 to support Canadian contractor working on Canadian programs assessment; \$30,000 Davis Foundation proposal was drafted by Coordinator but submitted through National Wildlife Federation |
| Ecosystem Indicator Partnership | NERACOOS | \$15,000 | | | | Funds to support April 2011 user workshop at Sea Coast Science Center |
| - | NERACOOS | | | | \$82,000 | ESIP to collaborate with other indicator efforts in New England; present region-wide information |
| | EPA/GEOSS Program | | | \$175,000 | | |
| State of the Environment | Agency contribution EPA | | \$6,000 | | | Secured agency staff to write eutrophication theme paper |
| | Davis Conservation Foundation | | | | \$45,000 | |
| | Island Foundation | | | | \$40,000 | |
| | Jane's Trust | | | | \$35,000 | |
| | Sea Grant | | | | \$12,000 | |
| Climate Change | NOAA/CSI Coasts | | | | \$280,000 | Proposal engaging five state agencies, the provinces, three non-profits and a university; secured in excess of \$500K in cash and inkind match |
| Council priorities | US Congress | NA | | | Pending | Prepared New England Coasts Program Office authorization language; promoted language with members of Congress/staff |
| | US Congress | | | | | Requested \$10 million for NROC/GOMC to support science, education, indicators, monitoring and data management |
| | 9 – March 2011) | \$128,750 | \$16,000 | \$203,000 | \$610,225 | |
| Total Fund Dev | velopment Expenses | \$67,077 | | | | July 2009 - March 2011 |



Initiative Purposes

- Jointly identify and cooperatively implement projects so as to accelerate the pace of coastal and marine stewardship;
 - Strengthen inter-organizational collaboration and leverage limited resources

Progress Report – May 2011

| October 27, 2010 Priority Projects (2-3 page narratives are available for each project) | Progress |
|--|----------|
| Produce high-resolution maps of the ocean floor spanning the region's highest priority | X |
| geographic areas | |
| Create an atlas (e.g., database or spatial data layers) of the spatial extent and intensity of | X |
| consumptive and non-consumptive human uses of the ocean | |
| Develop protocols for environmental assessment, monitoring and mitigation | X |
| Develop and test a New England/Maritimes methodology that describes the economic | |
| value of ecosystem goods and services | |
| Conduct research to enhance our understanding of regional climate change impacts | |
| Develop regional ecosystem management plan | X |
| Create a data management distributed portal/network | |
| Regional nutrient loading to coastal waters from land and air sources | X |
| Bio-regional (web-based indicators)/Ecosystem States tool (BEST) | |
| Coordinated ecosystem health communication strategy for New England/Maritimes | X |
| Develop a northeast Coastal hazards directory | X |
| Coordinated coastal hazards messaging, training and outreach | X |
| Coastal storm impact forecasting | |
| Inter-organizational Collaboration | X |

Produce high-resolution maps of the ocean floor spanning the region's highest priority geographic areas

<u>Project description</u>: Regional scale high resolution seafloor mapping products (e.g., multi-beam, side scan, sea bed, etc.) are needed (as well as site specific maps) to guide the siting of alternative energy projects and manage protected areas, support planning level analysis of in-water development, and evaluate anthropogenic impacts to marine habitats including oil spills, sewage outfalls, boating and fishing practices, dredging, and disposal.

<u>Tasks</u>: A seven step process was developed by the Partners that would produce a strategy to prepare mapping products that meet end-user needs (e.g., set the protocols for data quality and data dissemination) and release map products including on-line discovery of metadata).

<u>Progress</u>: Two follow-up conference calls were organized to support planning for a summer 2011 workshop. (NOAA/CSC has offered funding and in-kind support is being explored by the NOAA North Atlantic Regional Team, ME Coastal Program, NERACOOS, URI and USGS.) A steering committee is being formed and consists of state, NROC, academic and federal representatives.

Create an atlas (e.g., database or spatial data layers) of the spatial extent and intensity of consumptive and non-consumptive human uses of the ocean

<u>Description</u>: Prepare and disseminate an on-line database, information management system or data layers that describe the spatial extent and intensity of consumptive and non-consumptive human uses



of the ocean (e.g., location of shipping lanes, concentrations of commercial fishing activity, aquaculture sites, spatial patterns of recreational use protected areas, marine archeology, etc.) to promote an understanding cross-sectoral impacts.

<u>Tasks</u>: Five priority actions were identified that would lead to the development of a regional information management system, acquisition of new data and assess user satisfaction with the information products.

<u>Progress</u>: NROC, in partnership with Third Sector New England, has secured the resources and hired John Weber for 12-months to serve as the NROC Coastal and Marine Spatial Planning Managing Director. John has four primary duties including "... develop a process to enable NROC and partners to define and represent ecologically significant areas and human use areas in the Northeast". The Maine Coastal Program is also contracting with the Island Institute to gather and present human use data for coastal Maine.

Develop protocols for environmental assessment, monitoring and mitigation

<u>Description</u>: Develop and test standardized protocols for baseline studies and monitoring for the collection and comparison of scientifically valid and comparable data for specific offshore renewable energy issues that seamlessly integrate with a newly designed conceptual framework and approach cumulative environmental impact evaluation of offshore renewable energy development.

<u>Tasks</u>: Describe anticipated impacts and risks (based on experiences elsewhere); identify regional data requirements; create consistent data collection procedures (including management, access, ability to aggregate); develop a method for public and private pooling of funds to pay for data collection; develop a method to assess impacts of new uses, existing uses and their interaction; create consistent monitoring protocols; create method to record "lessons-learned" and adapt management strategies; develop strategy to integrate into decision-making process.

<u>Progress</u>: The National Ocean Partnership/BOEMRE is funding a two-year project to perform the following: 1) develop and test standardized protocols for baseline studies and monitoring for the collection and comparison of scientifically valid and comparable data for specific offshore renewable energy issues that are developed in coordination with and ultimately supported by scientists, regulators, and industry; and 2) develop a conceptual framework and approach for cumulative environmental impact evaluation of offshore renewable energy development, as part of a larger framework for a site evaluation tool for decision makers. The project manager is Jennifer McCann, URI Coastal Resources Center/Rhode Island Sea Grant.

Create a data management distributed portal/network

<u>Description</u>: An integrated, regional data management network that is robust with searchable metadata; interoperable with existing state, provincial, federal and non-profit data management investments; and is user friendly.

<u>Tasks</u>: Develop data needs for supporting CMSP by interviewing regional managers; develop data profiles (scoping documents) for needed data themes; develop an information management system and the data layers needed; develop data viewer; develop data discovery mechanisms; and develop a communication strategy.

<u>Progress</u>: The Northeast Regional Data Portal Working Group, which includes MOP, NERACOOS, TNC, NOAA CSC, and GMRI has raised \$500,000 in cash and in-kind support. They have worked on: stakeholder identification of eighteen regional CMSP data priorities (e.g., vessel traffic, channels, energy



infrastructure, VTR data, shipwrecks, etc.), production of data profiles which describe cost and next steps needed for high priority regional data products, initiation of regional data product development, and implementing a prototype web site for data access, viewing and collaboration. (Note: these priorities mesh well with the human use atlas task described above.)

Bio-regional (web-based indicators)/Ecosystem States tool (BEST)

<u>Project Description</u>: This effort would track the condition of the region's ecosystem status and trends; and publicize and disseminate information through communication programs that serve all user interests.

<u>Tasks</u>: Identify priority audience(s) and needs; build on and expand ESIP and other indicator efforts (e.g., Maritimes/NE coverage to NY Bight); build interoperable data management into this regional effort; conduct an inventory of data and indicators; develop and implement communications strategy; etc.

<u>Progress</u>: In late March MOP, COMPASS, UMass Boston, NROC, NERACOOS and other regional partners raised approximately \$75,000 and convened 80 representatives of the region's indicator, monitoring, and management communities at a two-day workshop on the Boston waterfront. The objectives were to: improve familiarity with the indicator programs in attendance; share indicator programs' communication methods and communication challenges; explore management applications, indicator selection, funding and partnership challenges; explore strategies for improved short and long-term indicator program collaboration; and define a series of next steps towards improved coordination and collaboration and develop an implementation strategy (e.g., who could take the lead, funding, etc.). The result of the conference was agreement to create a New England community of practice that furthers the objectives described above. A steering committee is being formed.

In April, 2011 NERACOOS, the Gulf of Maine Council/Ecosystem Indicator Partnership and USGS convened 30 plus practitioners from throughout New England to discuss: the strengths and weaknesses of the indicator suites selected for the Gulf of Maine and how they would apply to southern New England waters; the usability of the Monitoring Map Tool to find adjacent data collection sites; the graphing and product output capabilities of the Indicator Reporting Tool; and discuss an implementation plan for building out a New England Indicator Portal.

Coastal Hazards Directory

<u>Project Description</u>: Create a web-based searchable database that would function as a directory of coastal hazards materials including documents, tools, data and pilot projects.

<u>Tasks</u>: Identify the content of the directory, and create the database and the input forms and dynamic web pages to view the content.

<u>Progress</u>: The New England States are in the process of creating their individual Storm Smart Coast pages, which facilitate the identification of directory content that would not duplicate existing products. In the interim it has been suggested that the directory focus on coastal hazards tools. Last year, NERACOOS developed a directory of coastal hazards observation tools

(http://coastalhazards.uconn.edu/saltmarsh/). The NERACOOS Projects Team will be reviewing the format of this page to recommend a final format so that the pages can be revised and made accessible through the NERACOOS website. Absent a database, a directory of other coastal hazards tools will be developed as a series of html pages. The host site for these might be the New England Storm Smart Coast Regional page.



Coordinated coastal hazards messaging, training and outreach

<u>Project Description</u>: Convene a series of webinars for coastal hazard and emergency managers and planners.

<u>Tasks</u>: Identify webinar topics, presenters and establish a schedule. Develop outreach products. <u>Progress</u>: NROC Coastal Hazards Standing Committee is the lead for the webinar series. A draft schedule has been developed. To maximize audience access, states are in the process of identifying potential video conferencing hubs.

Last fall, NERACOOS shared project suggestions with regional partners for an internal funding opportunity known as the NOAA Preserve America Initiative. The team decided to submit a proposal to develop a video of David Vallee's (NWS) presentation about New England Hurricanes. This project was not selected for funding.

Coastal Storm Impact Forecasting

<u>Project Description</u>: Complete the development of the Massachusetts Storm Reporter Database and expand the geographic area to include coastal New England. The purpose of this browser accessible database is to compile post-storm damage information that can be used to improve storm impact forecasting. This is a high priority product for the National Weather Service.

<u>Tasks</u>: The Massachusetts Office of Coastal Zone Management developed the database in 2010 and had generated the online form for data entry. The forms and searching capability to view the data could not be completed with available funding. NERACOOS agreed to provide funding via their planning grant to complete this regional database.

<u>Progress</u>: Significant progress has been made toward completing the database. Testing and viewing will begin in early May and the project will be completed by May 30, 2011.

Inter-organizational Collaboration

<u>Project Description</u>: In New England and the Maritimes there are a wide variety of government, non-government and government/non-government organizations engaged in ocean and coastal stewardship activities. Equally diverse is their legal basis (e.g., some created in federal or state statute, gubernatorial agreements, etc.), their longevity (e.g., several are a few years old while others have decades of experience), geography (e.g., spanning from the Canadian Maritimes to the NY Bight), membership composition, scope of interest (e.g., communications, resource management, research, education, policy, etc.) and financial capacity (e.g., dues driven, grants, federal appropriations, etc.) to name but a few distinguishing characteristics.

<u>Tasks</u>: A few organizations describe and assess differences and commonalities, describe shared agreement on vision or goal for collaboration (shared values) – "common ground", create a well-defined purpose that is real, practical and shared by the group.

<u>Progress</u>: NERACOOS (May 10th), NROC (May 19th), and GOMC (June 15th) will arrange for discussion of this situation at their spring meetings and determine if they want to explore these issues in greater detail. If so, each will designate three delegates to represent their interests in preliminary discussions and to report-back with options. (See 1-page narrative in Board meeting packet with options and recommendations.)